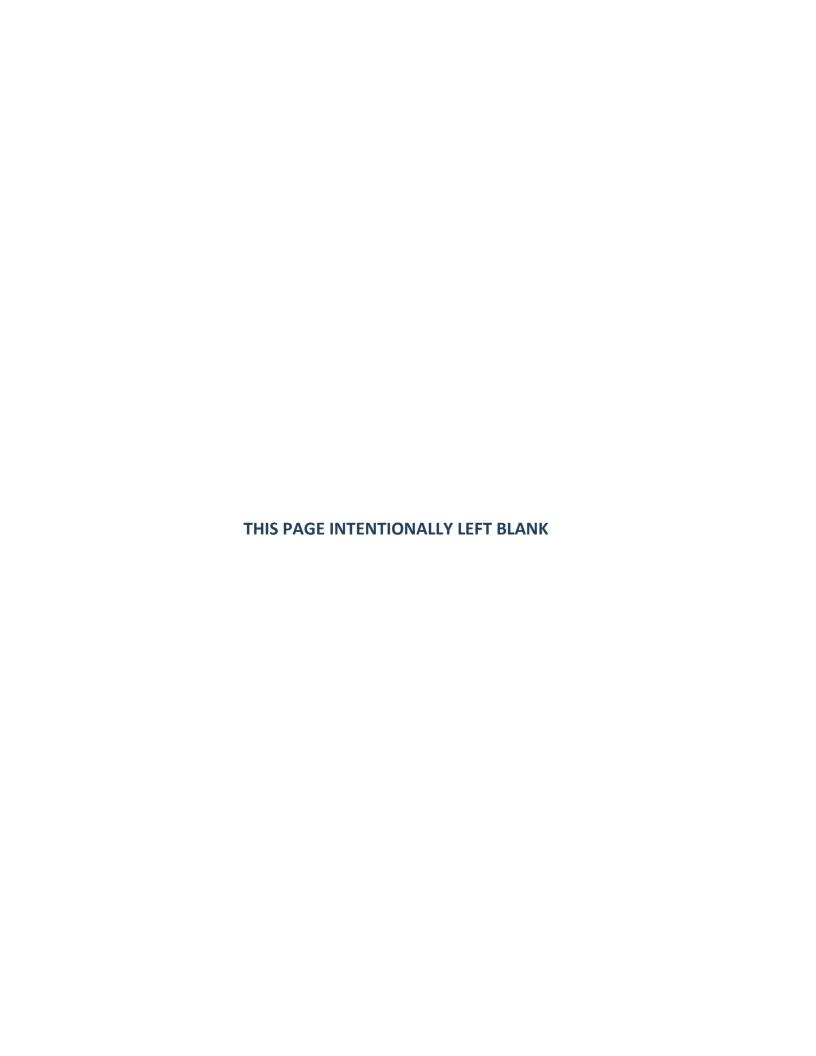
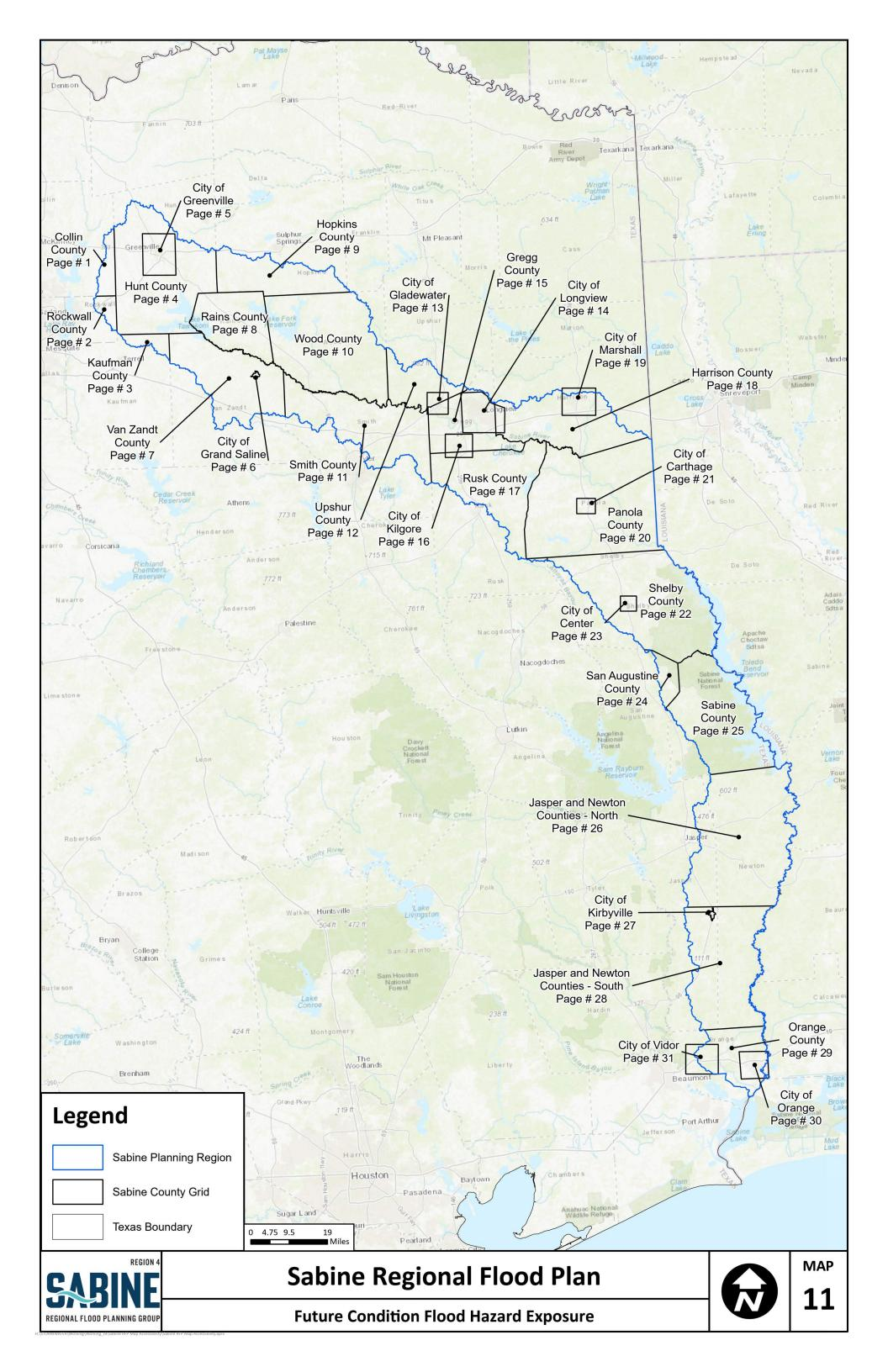
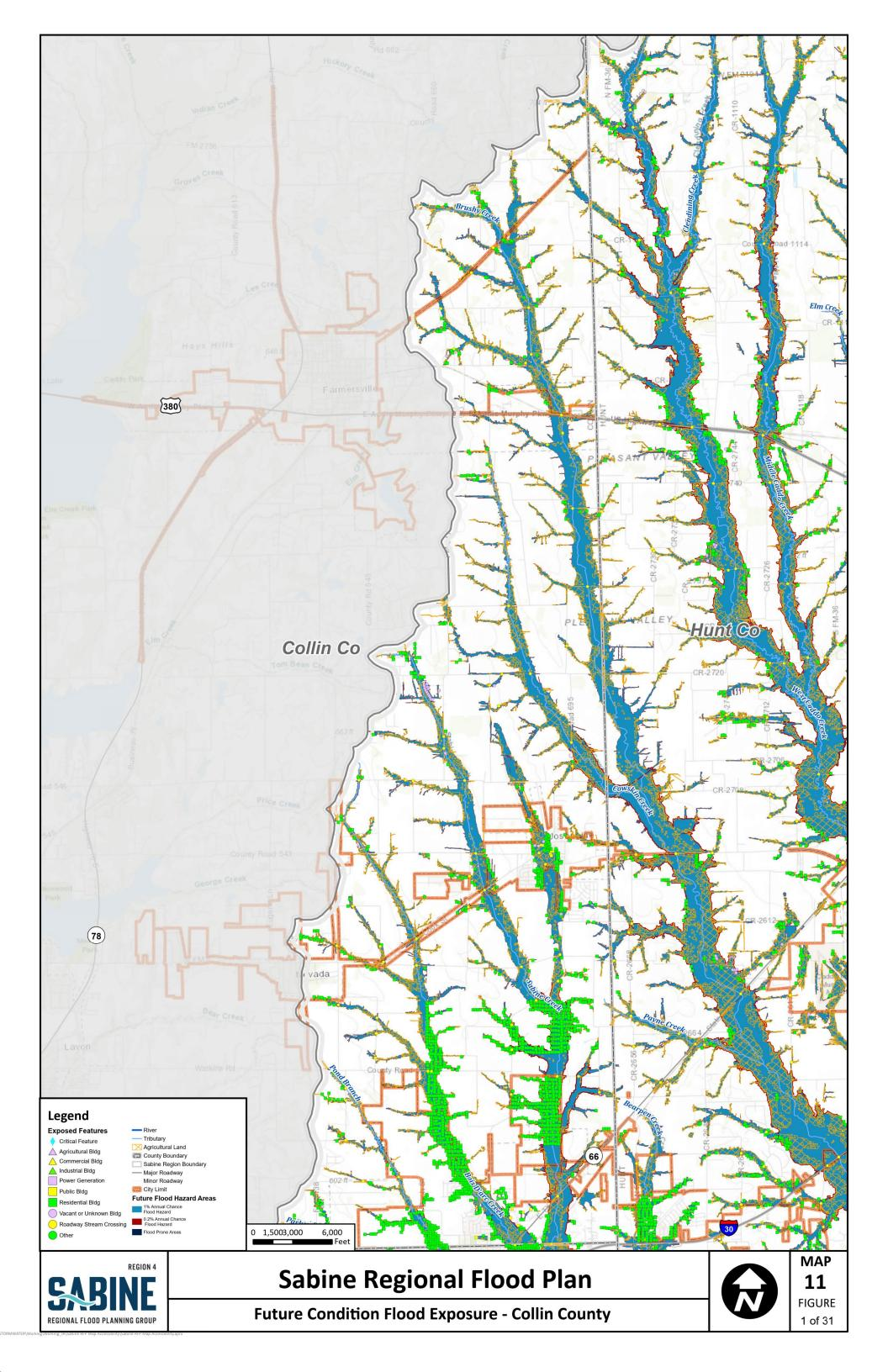
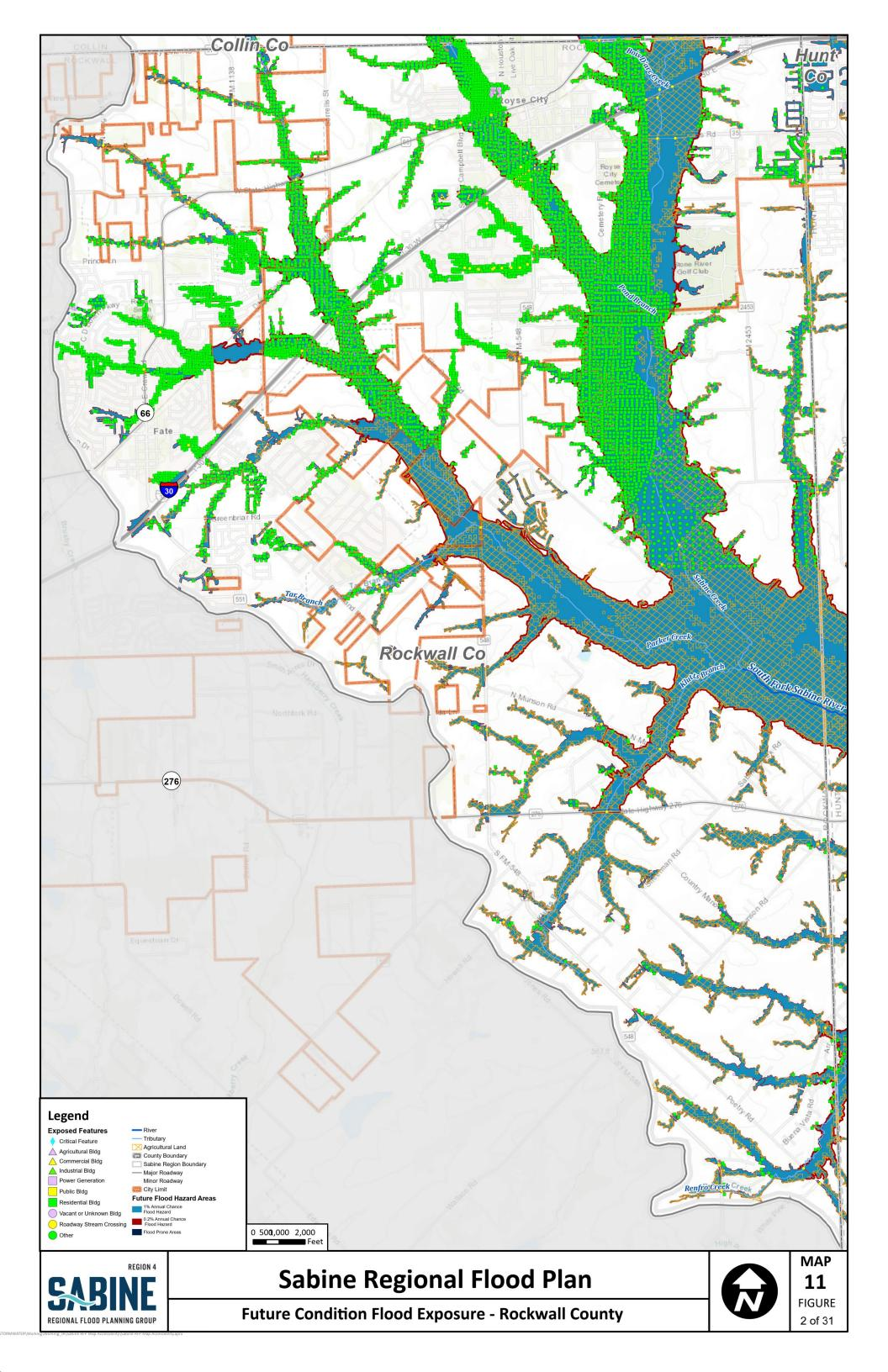
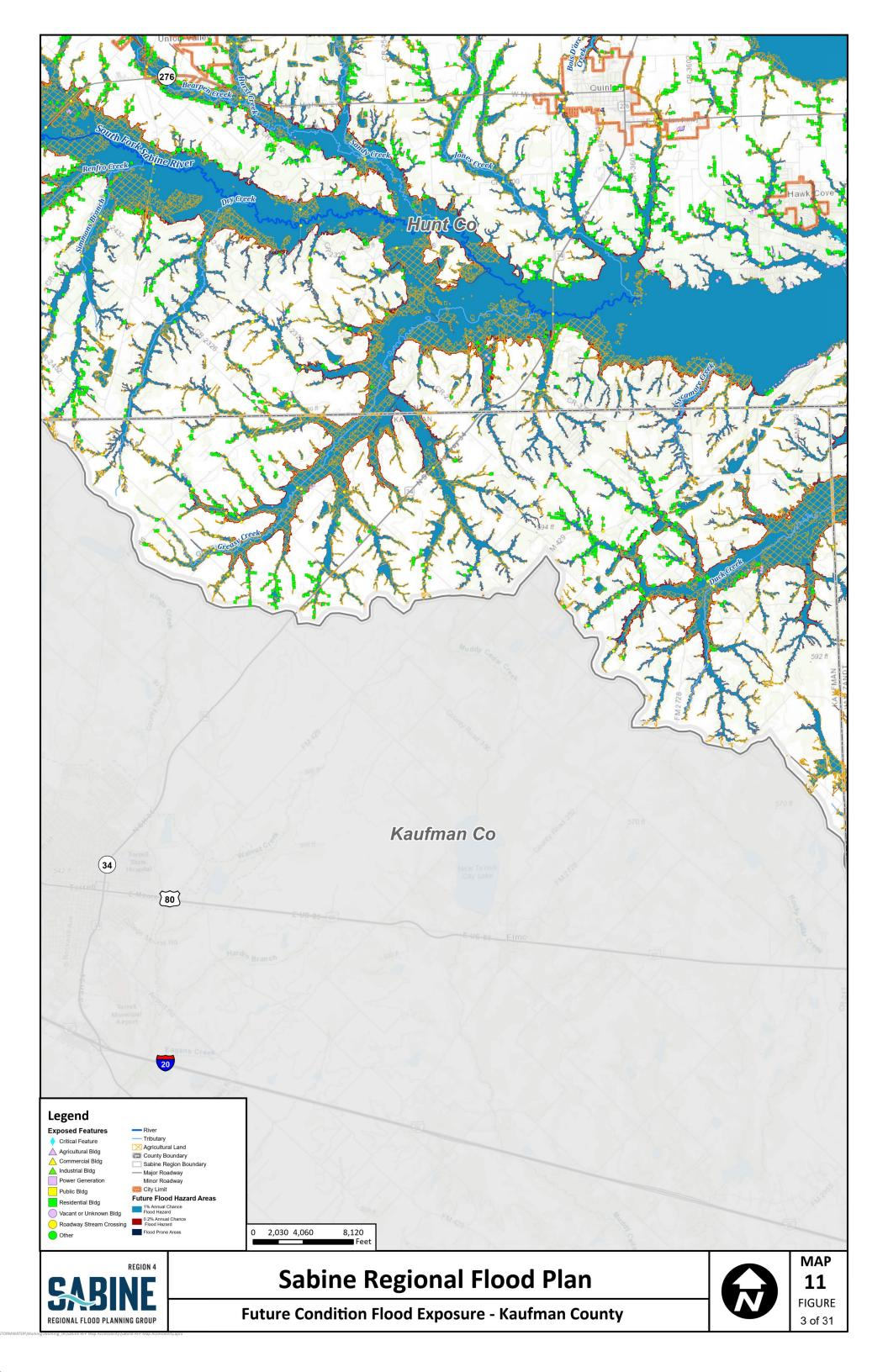
APPENDIX 2-A SUPPORTING MAPS FOR CHAPTER 2

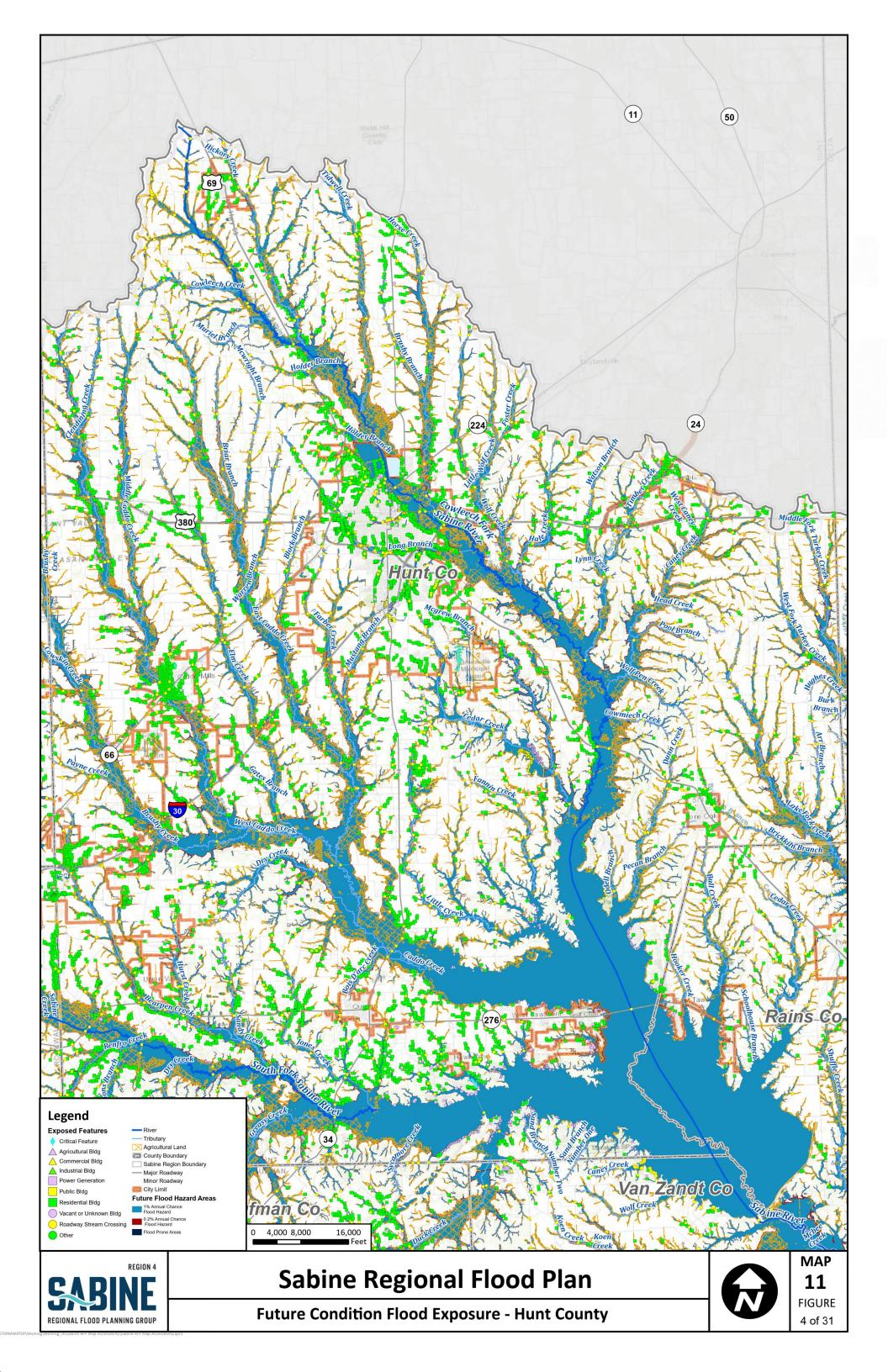


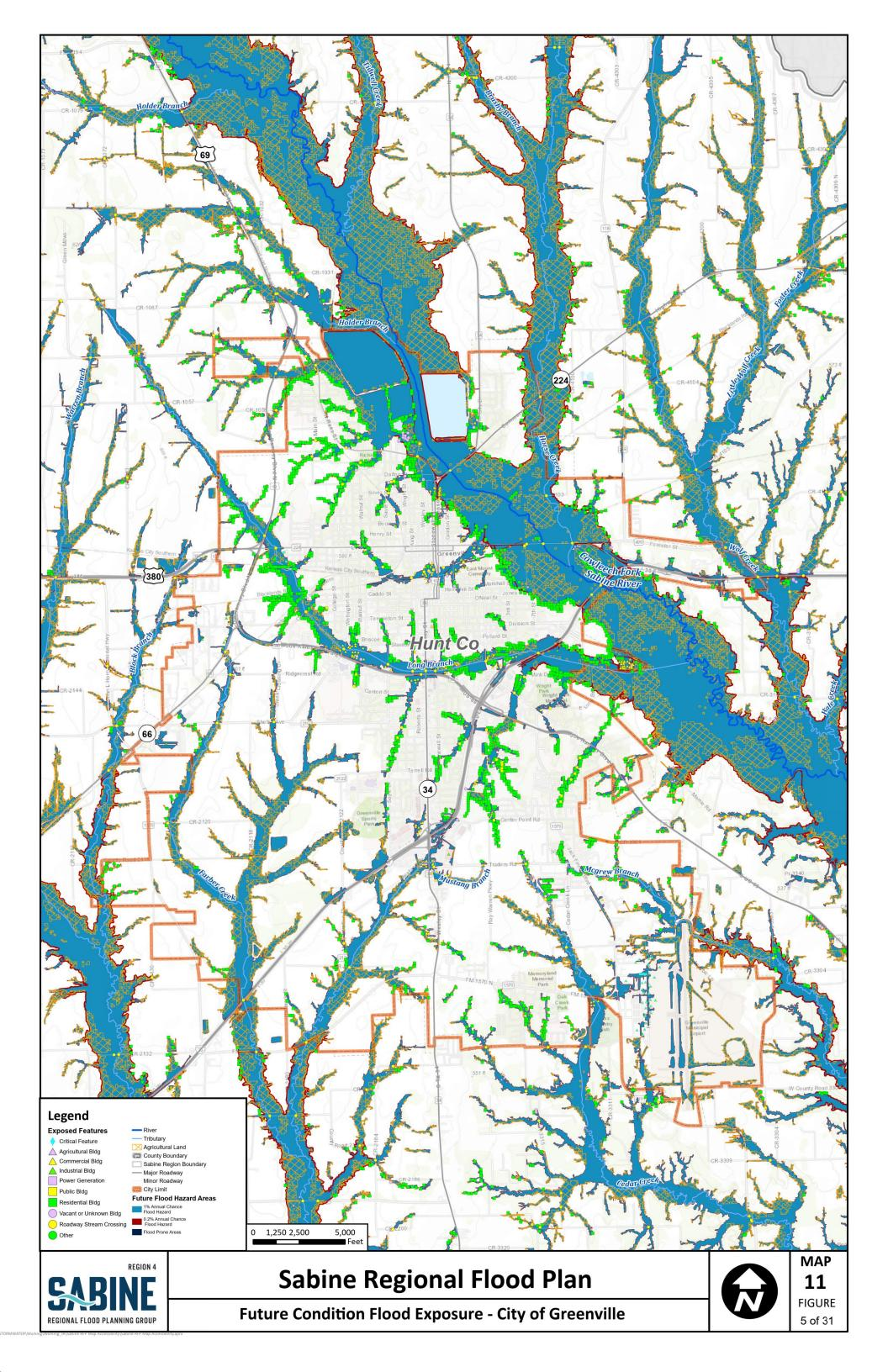


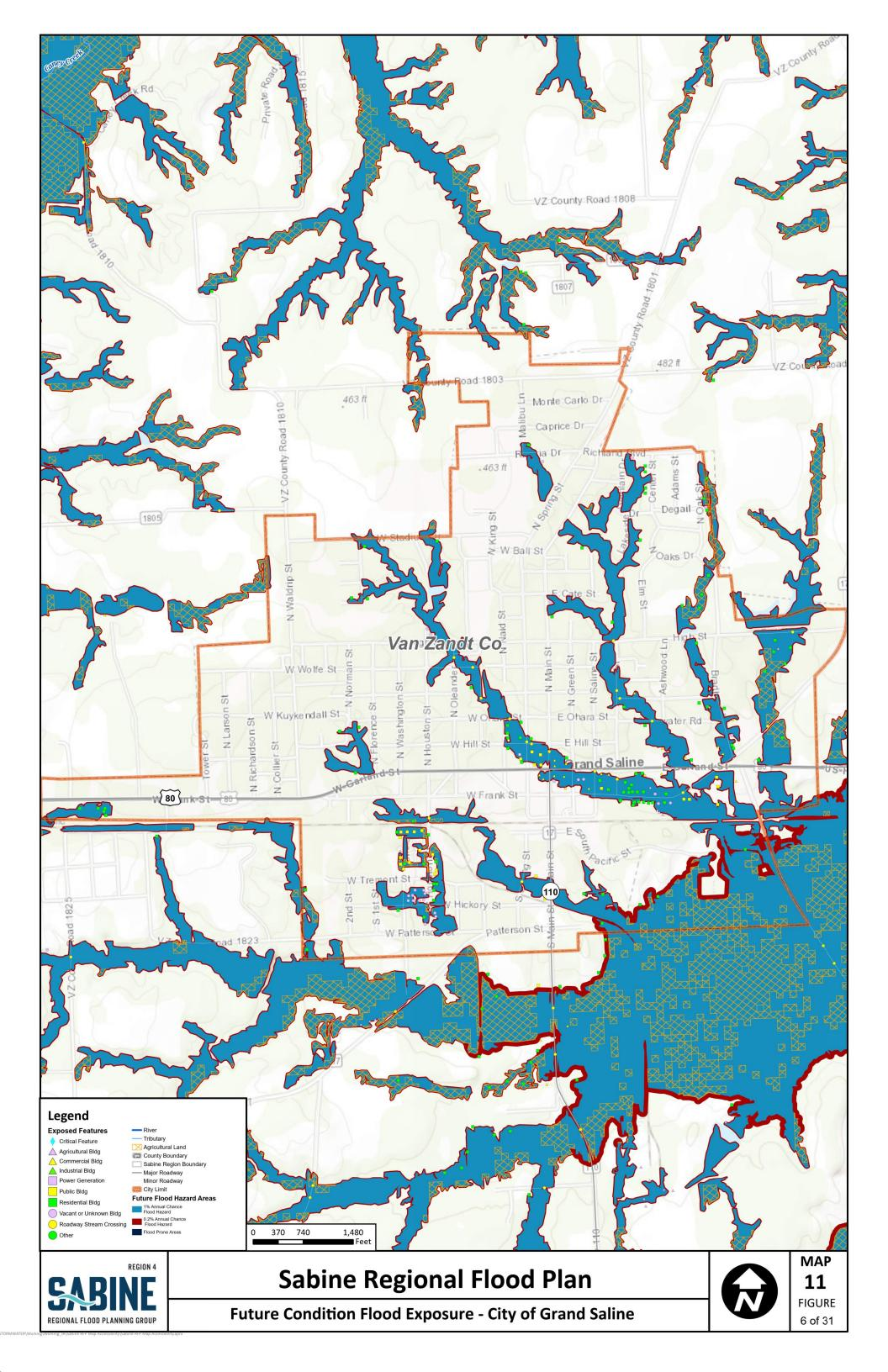


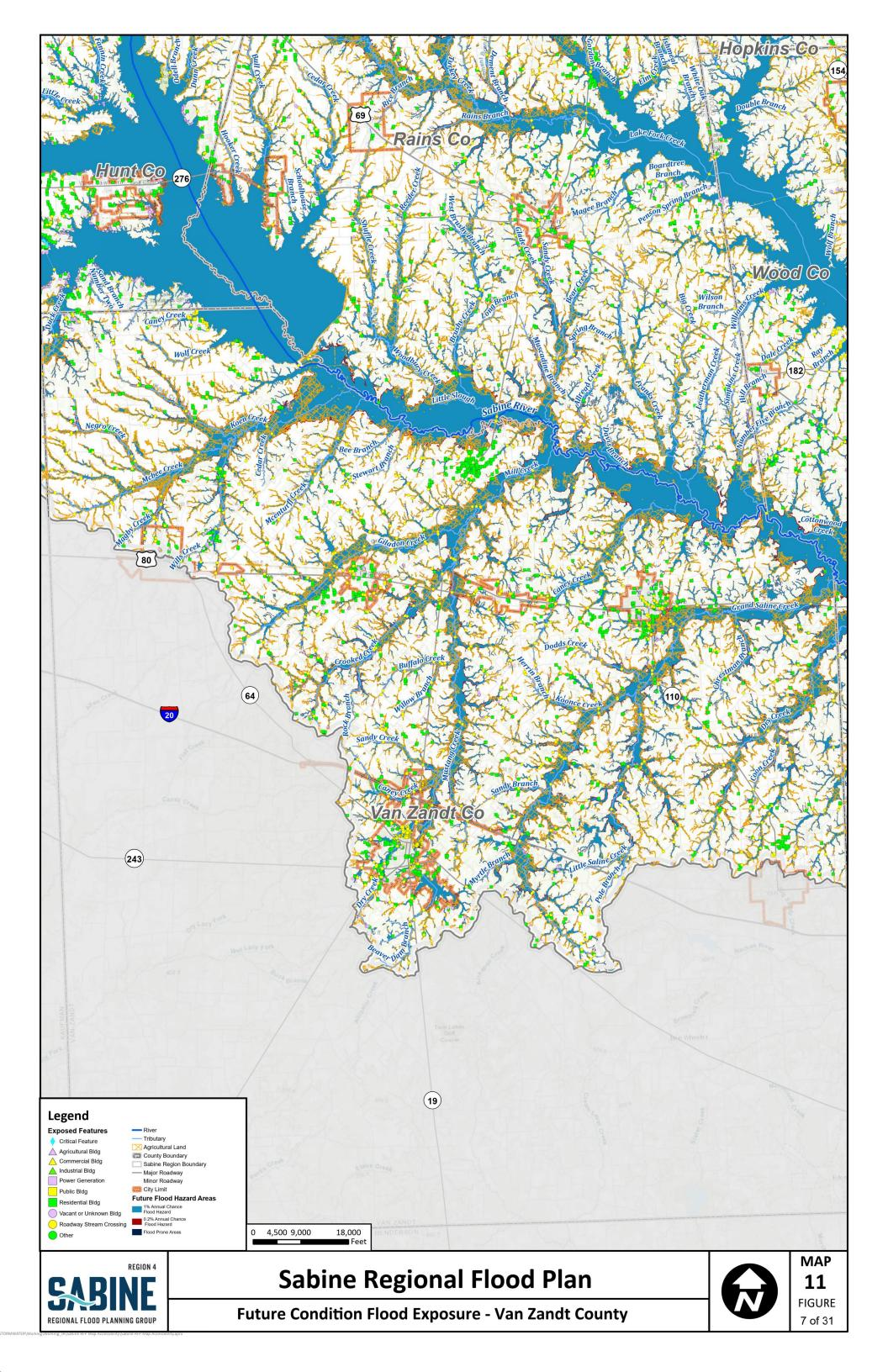


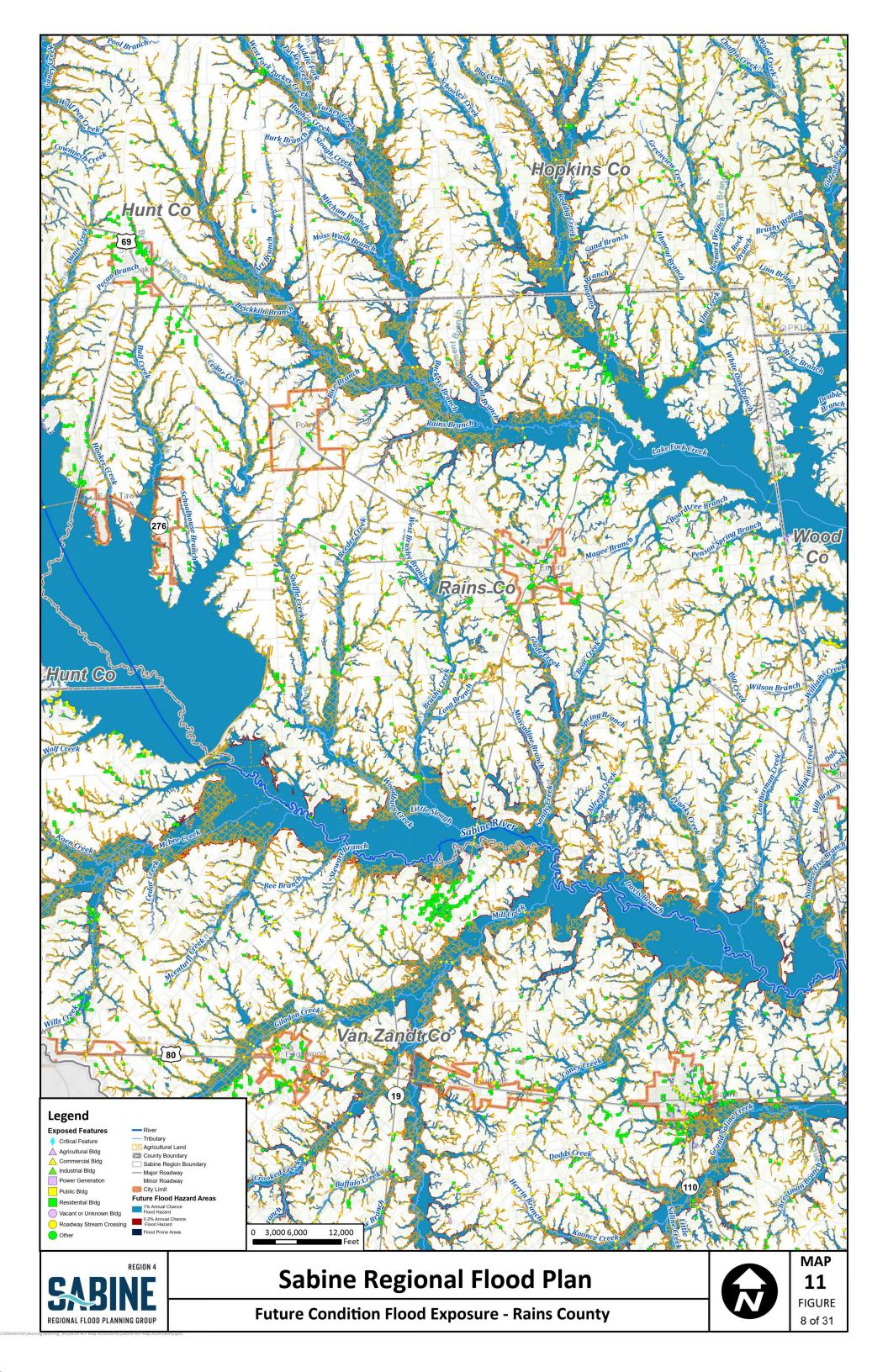


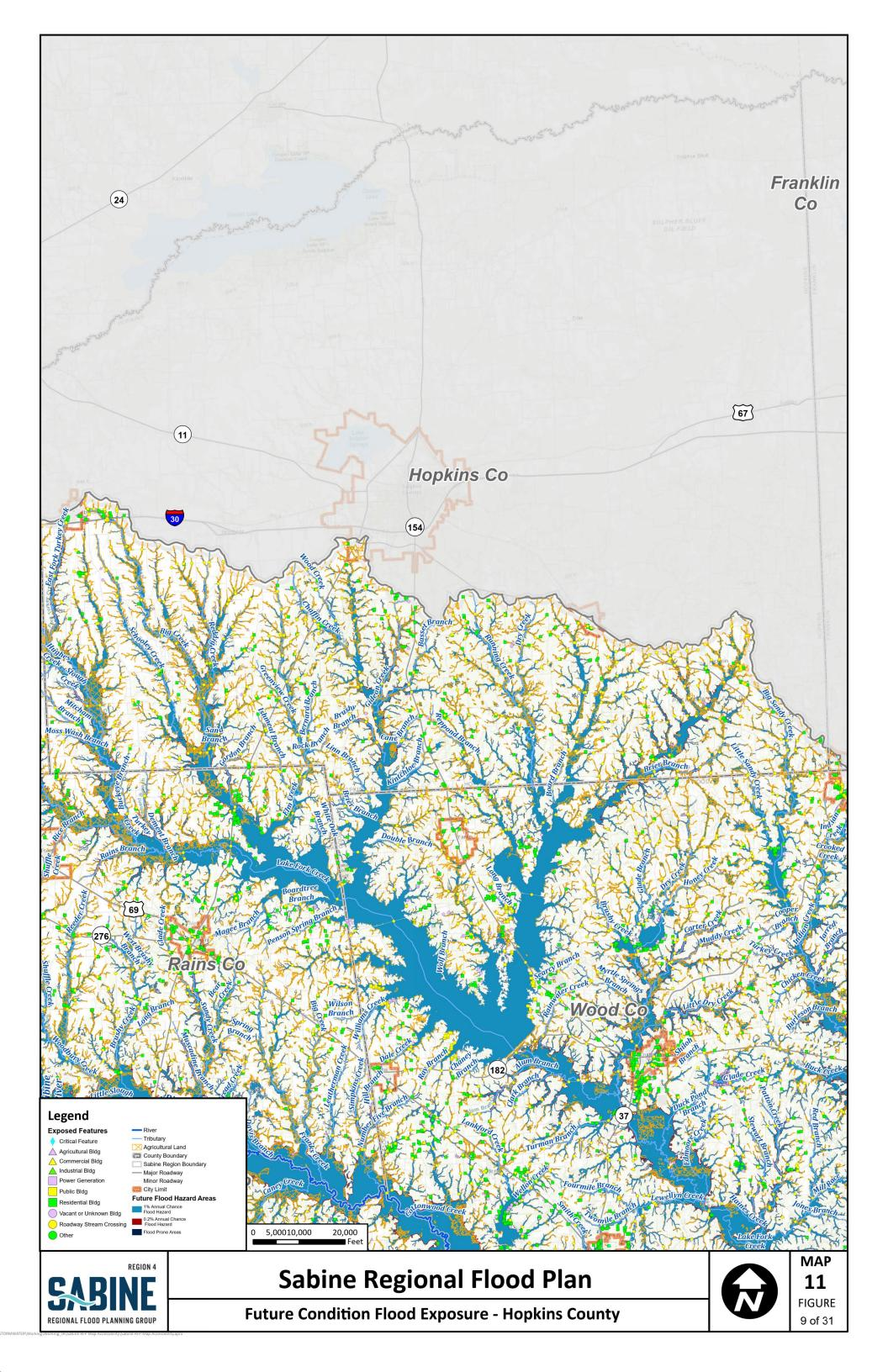


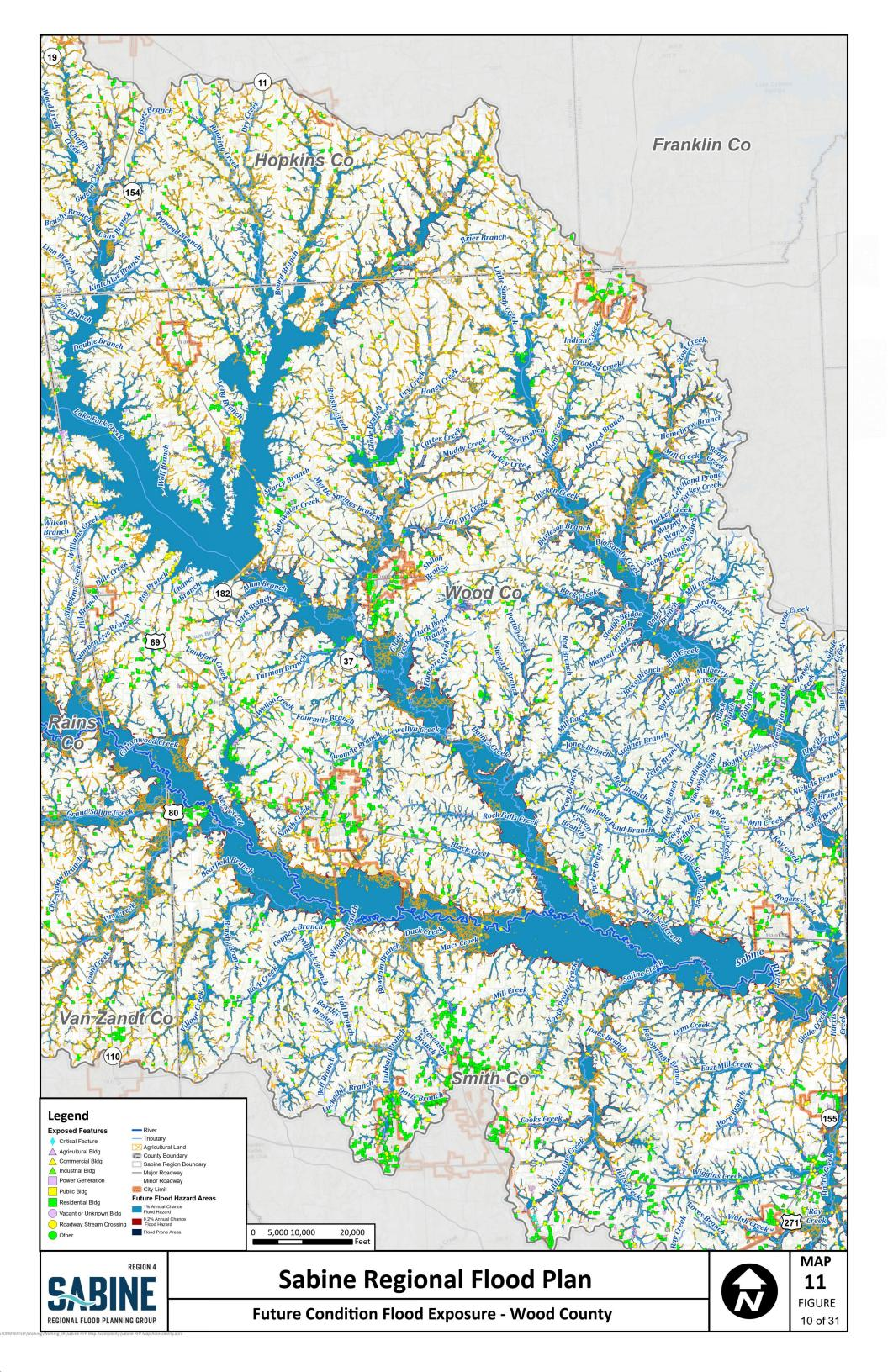


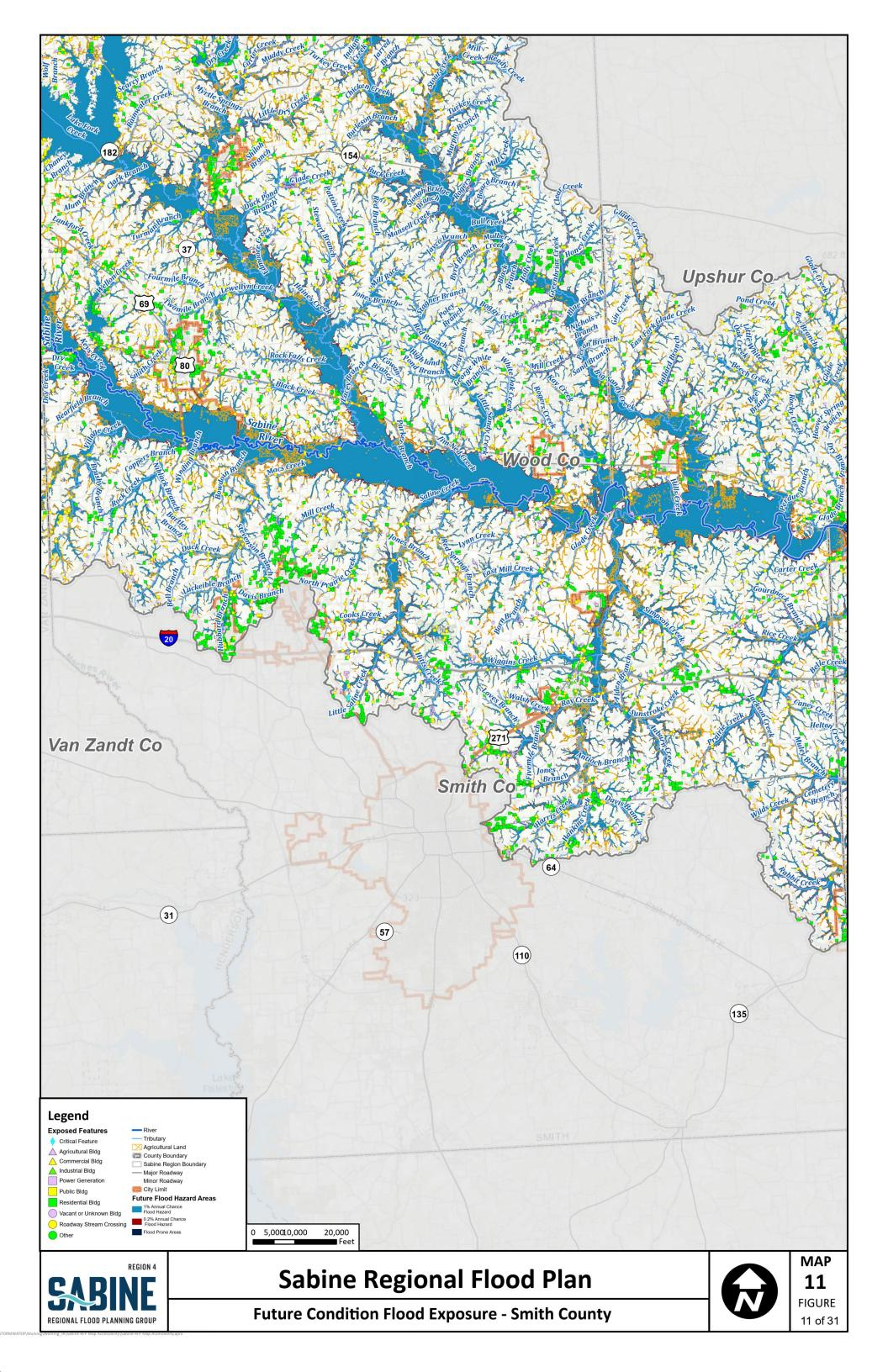


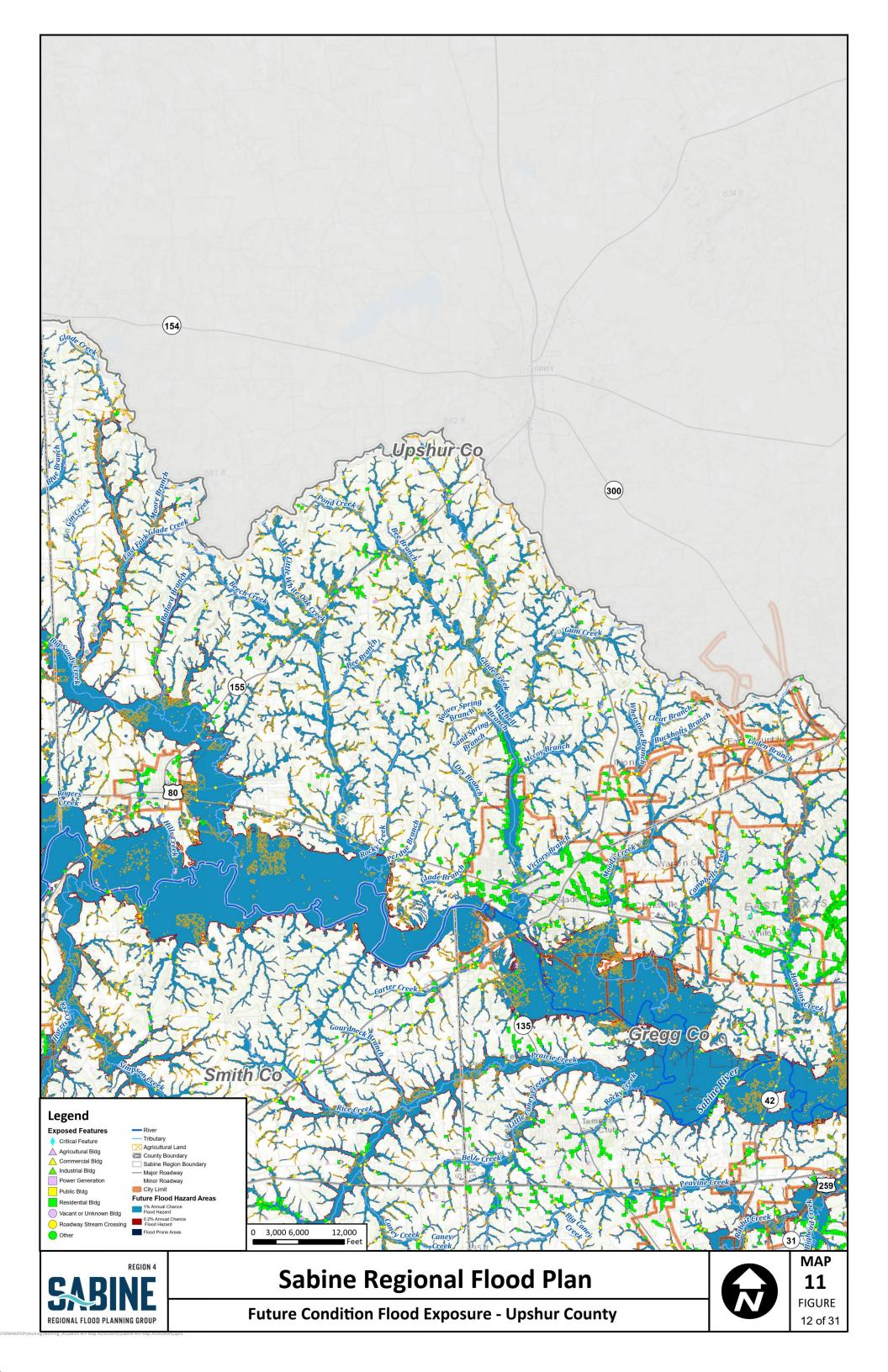


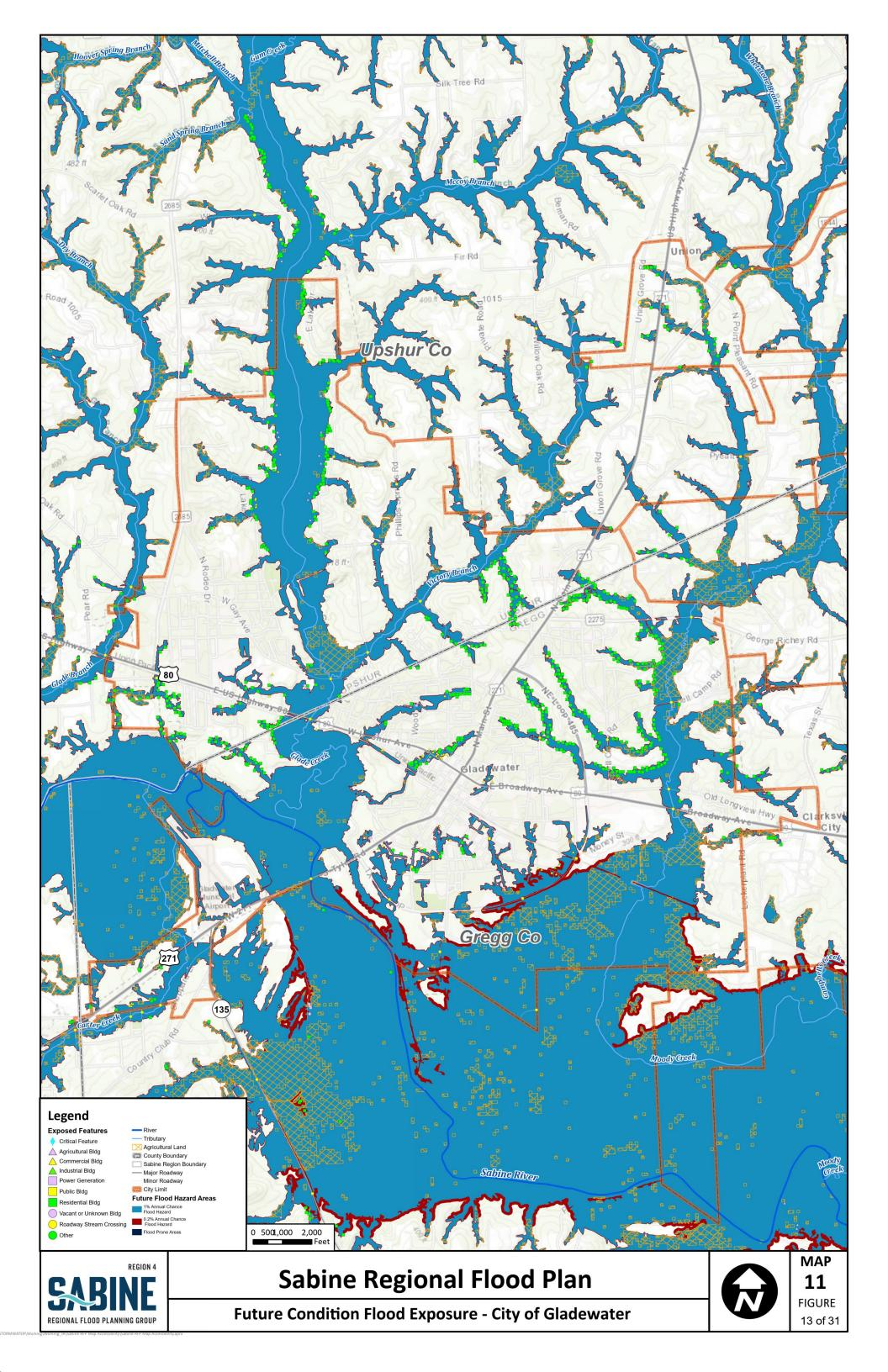


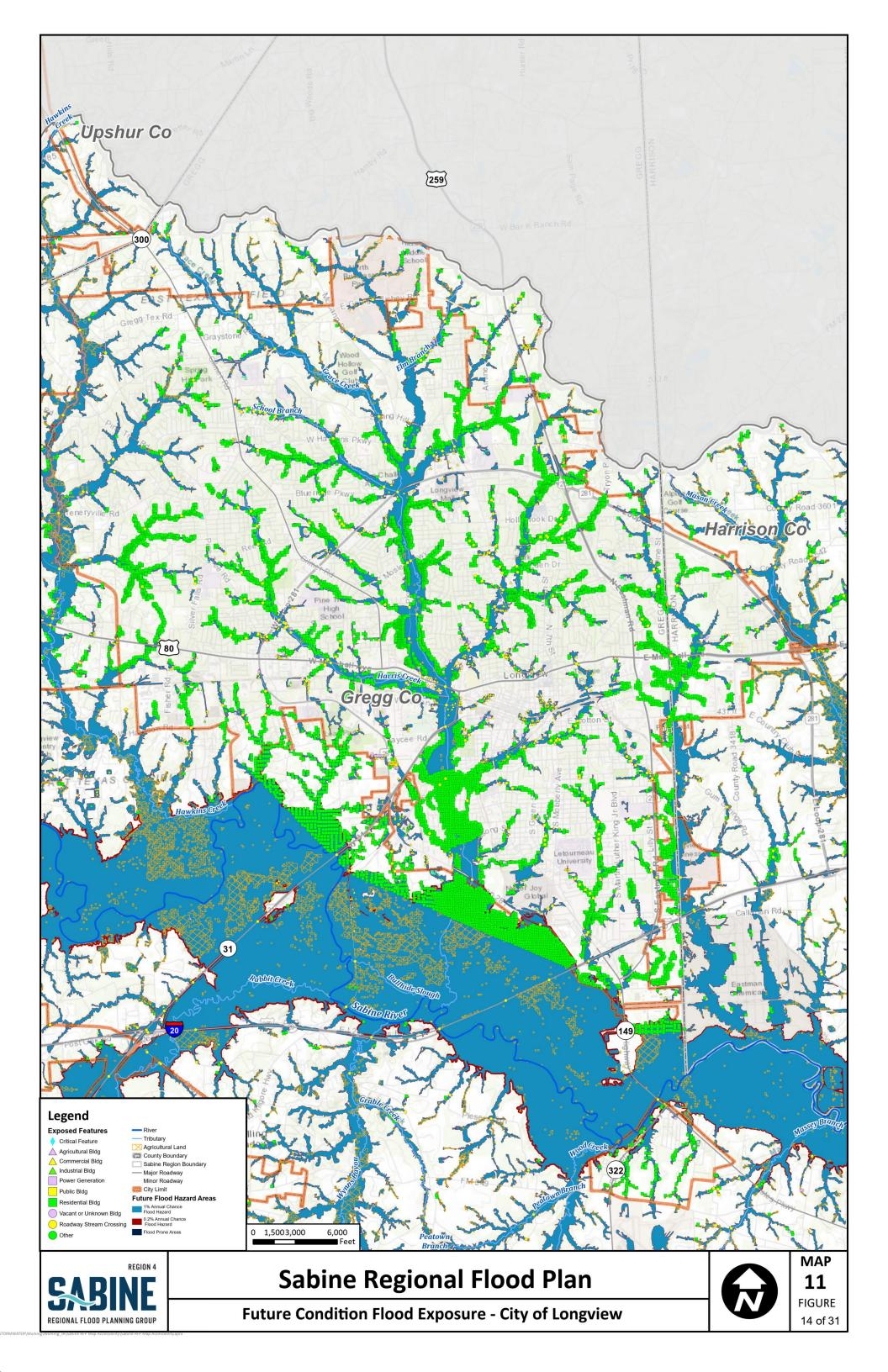


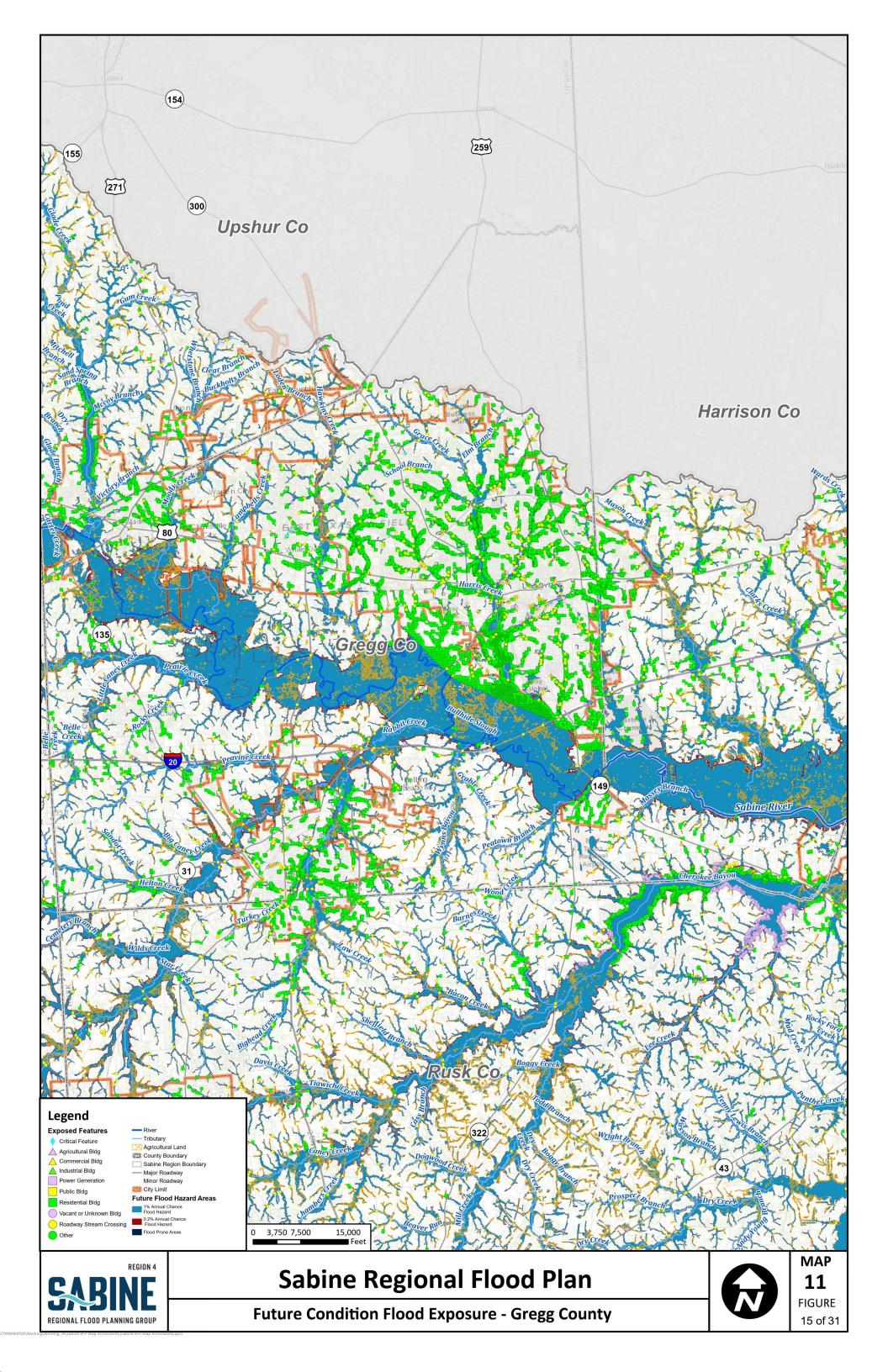


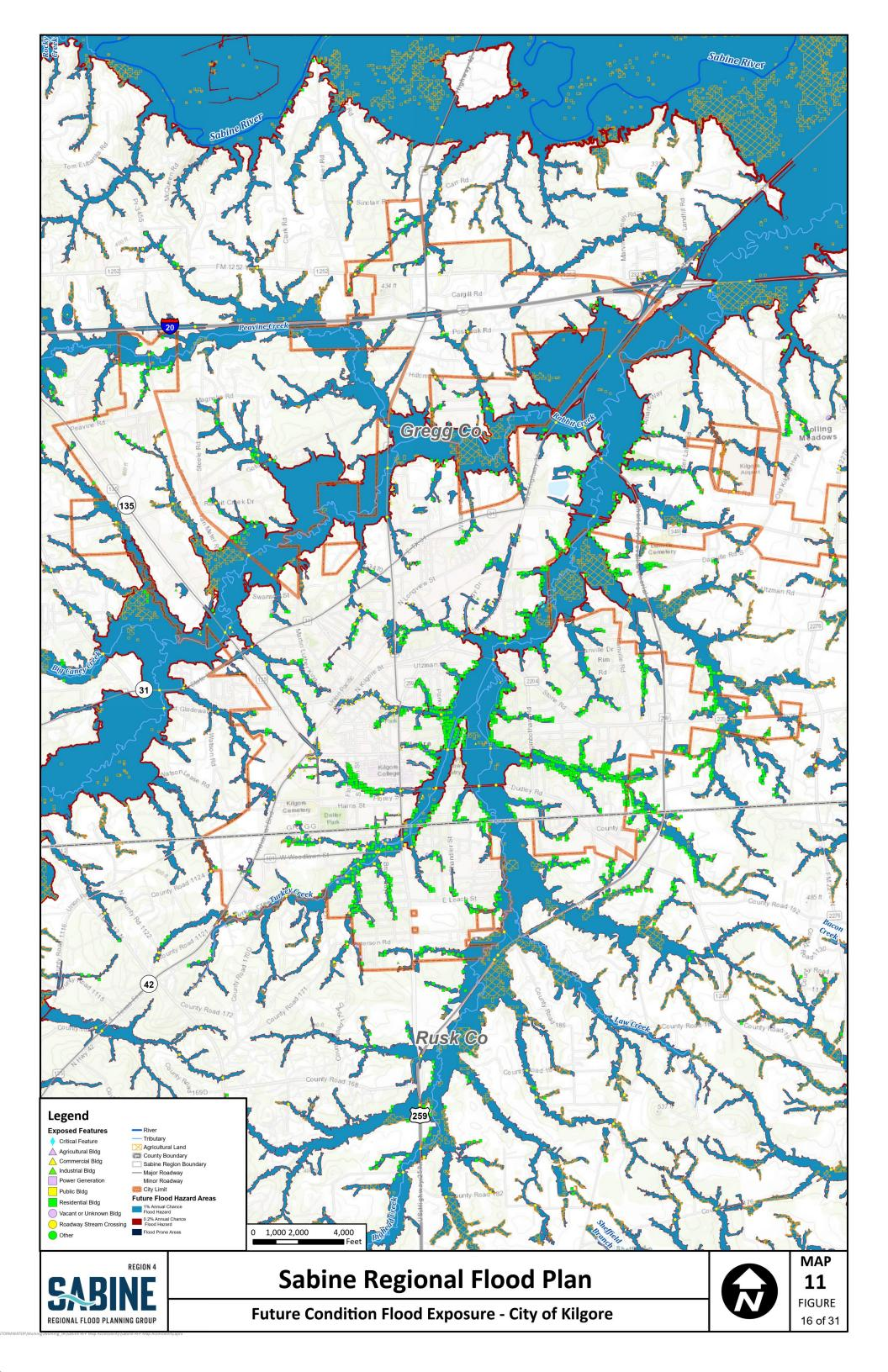


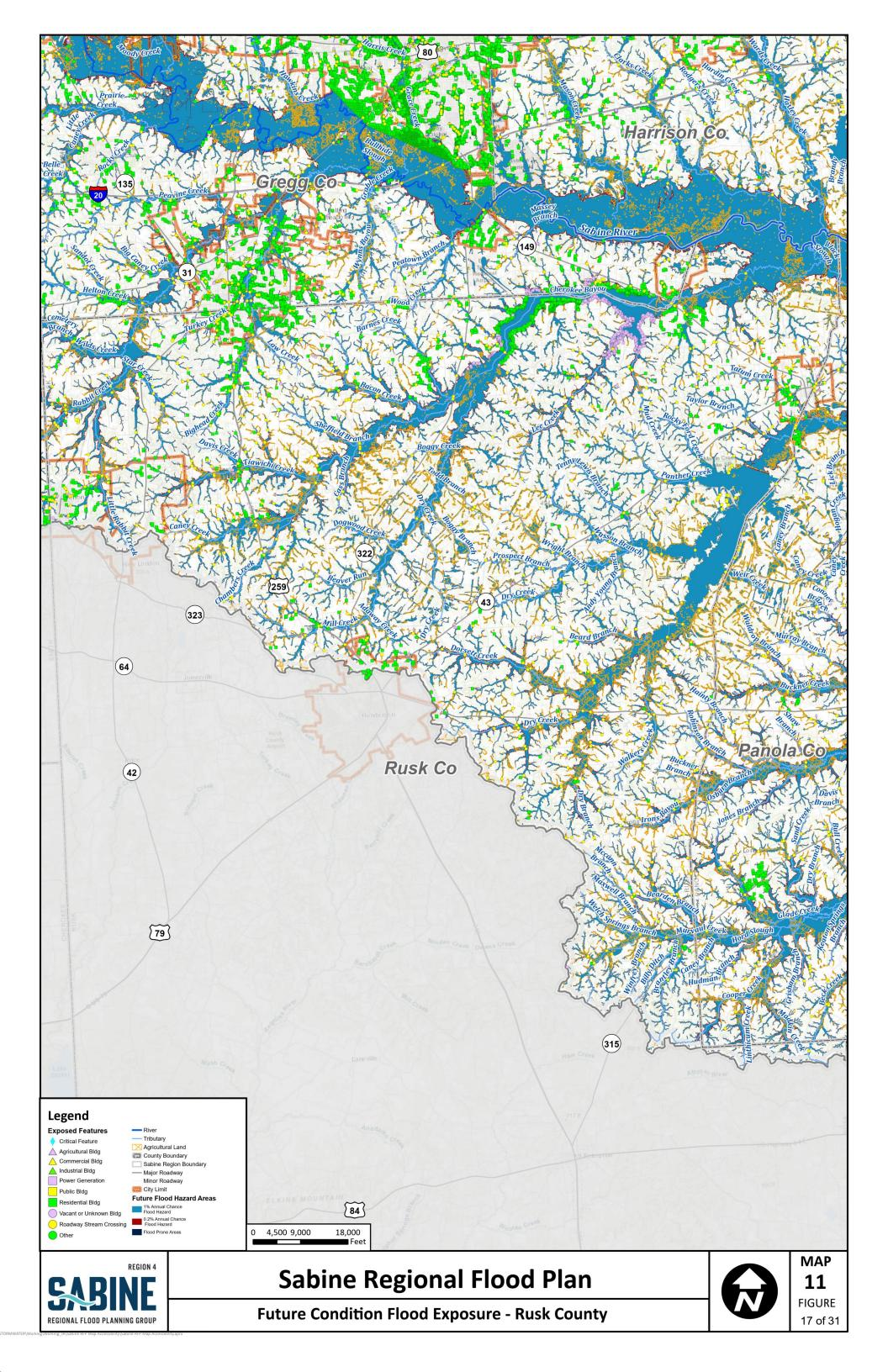


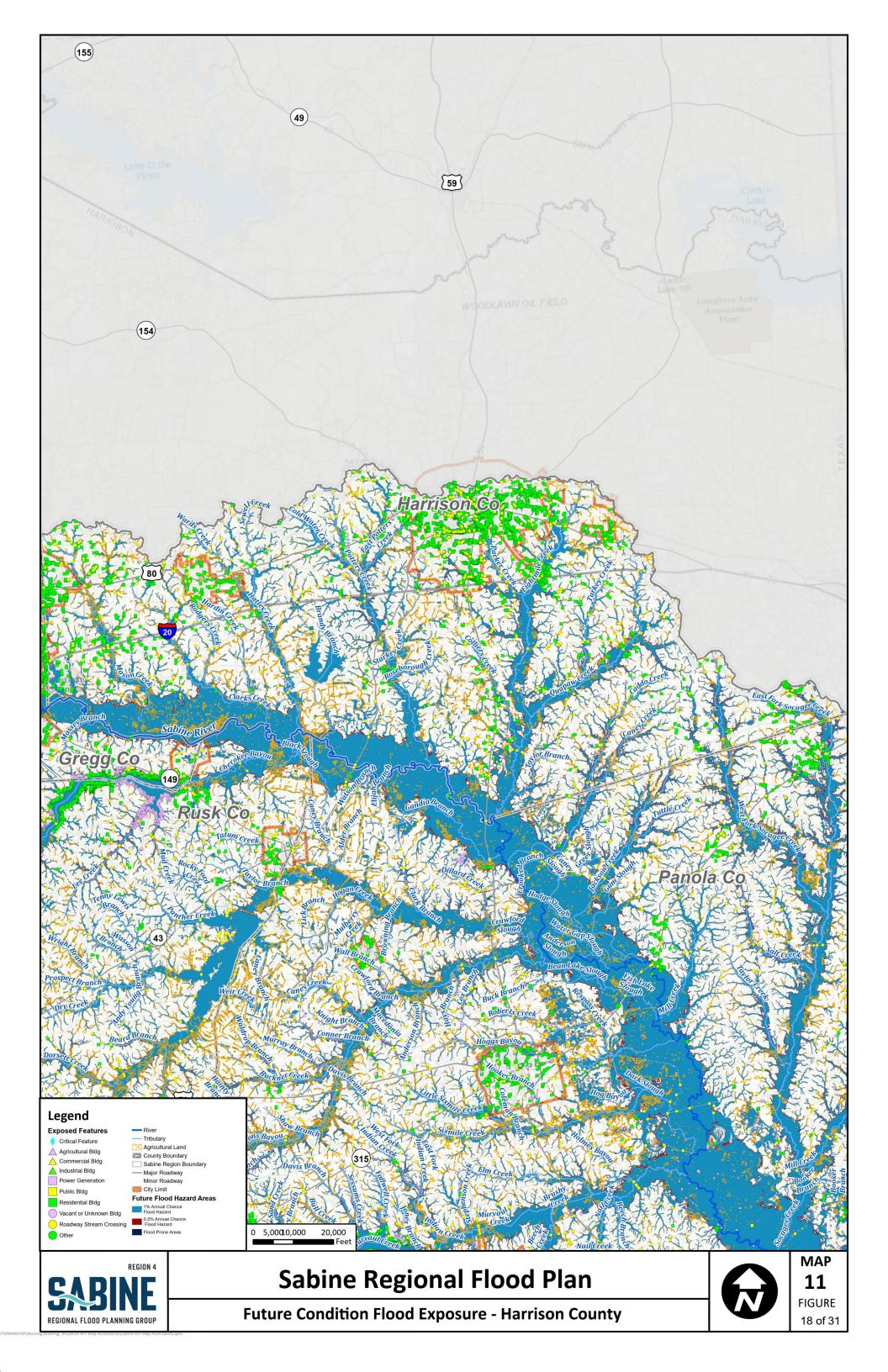


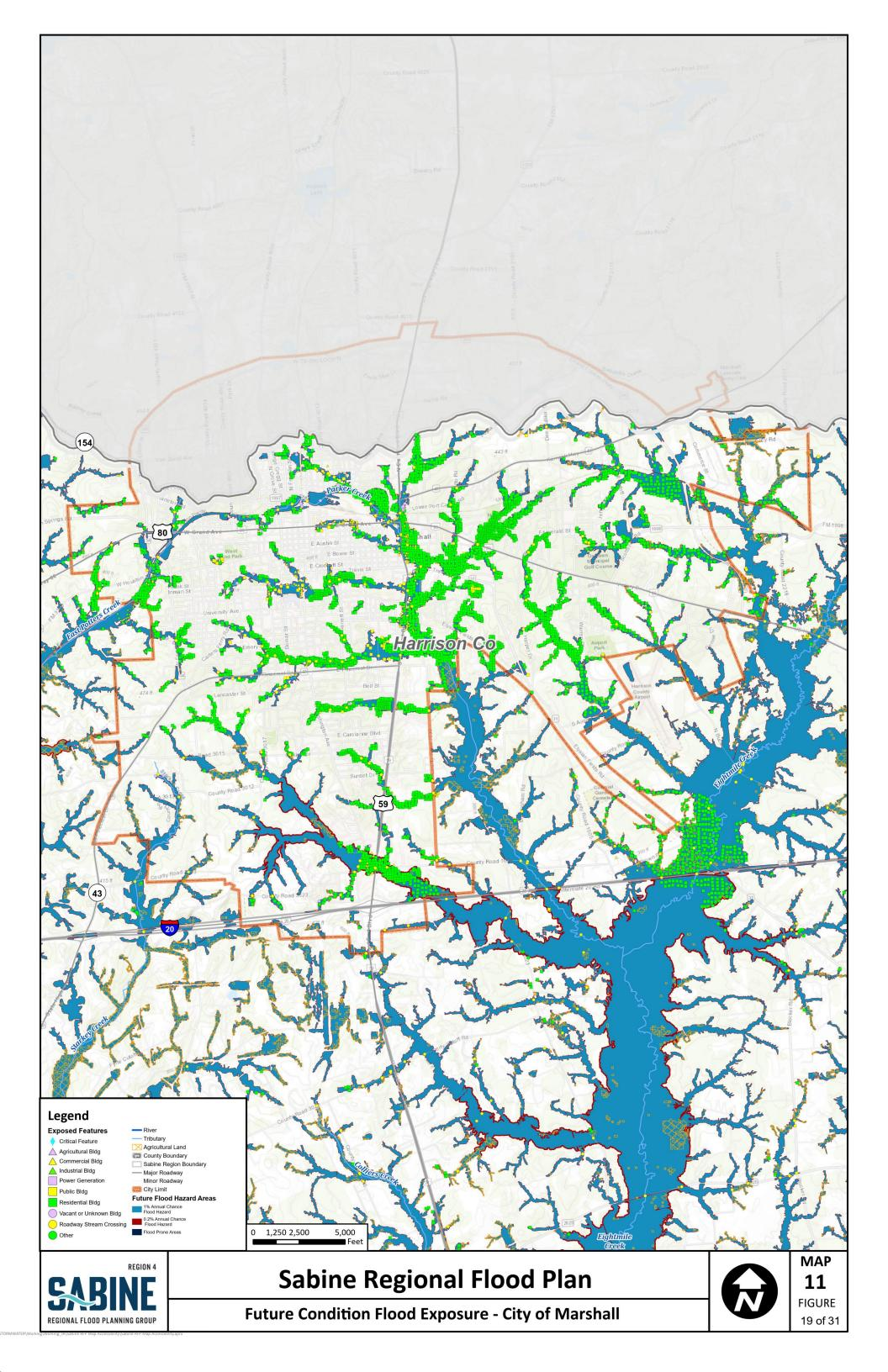


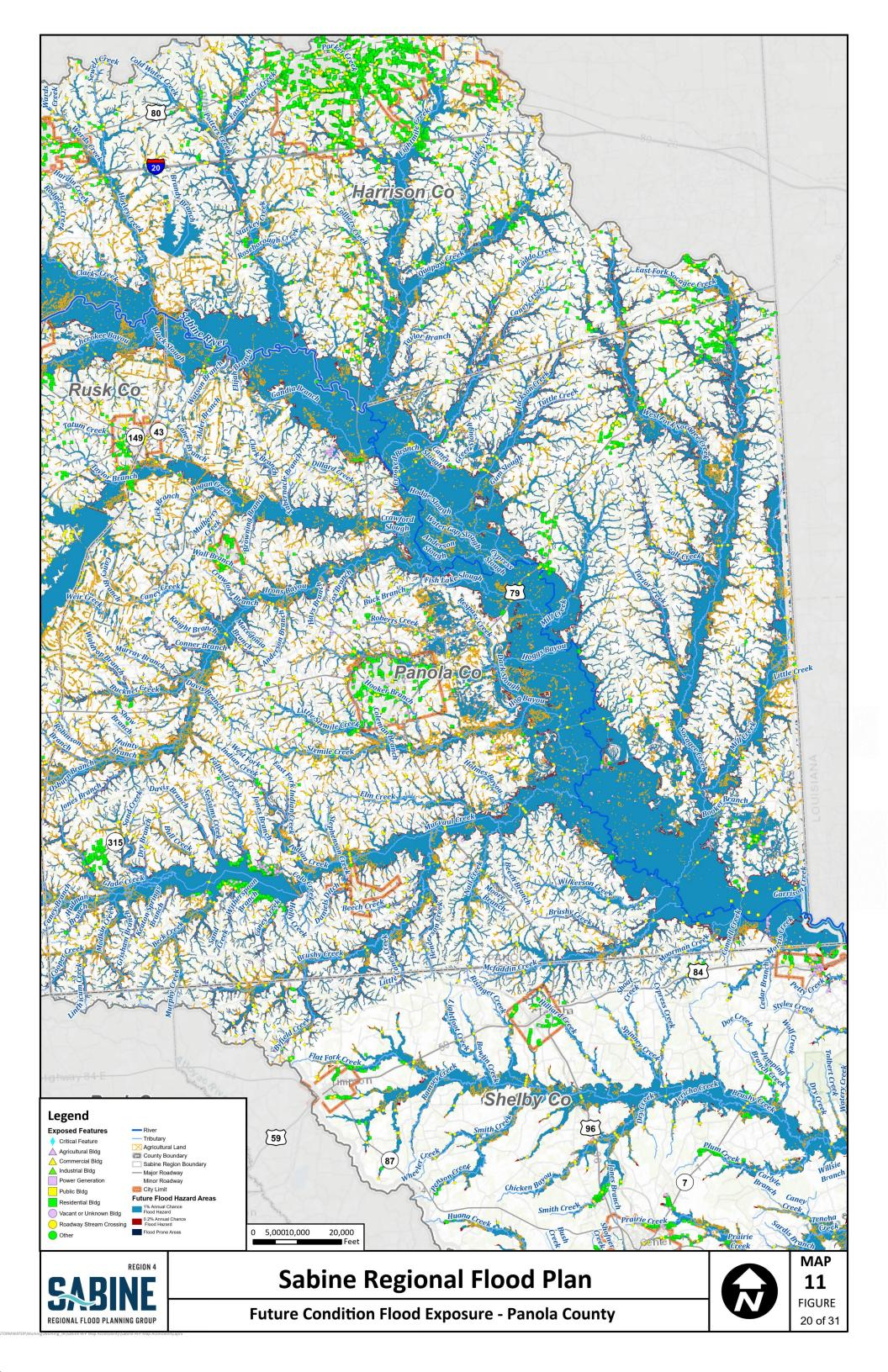


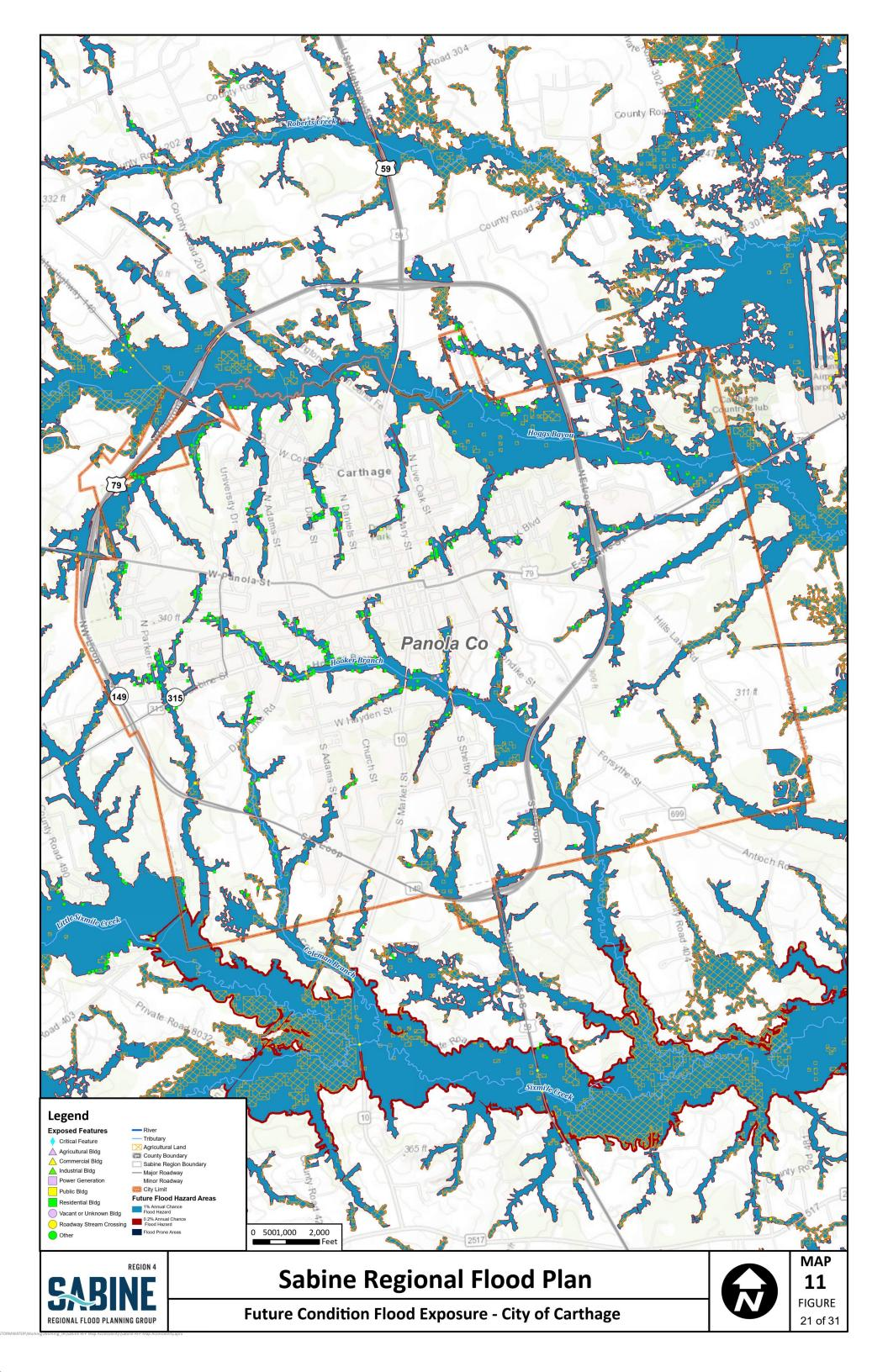


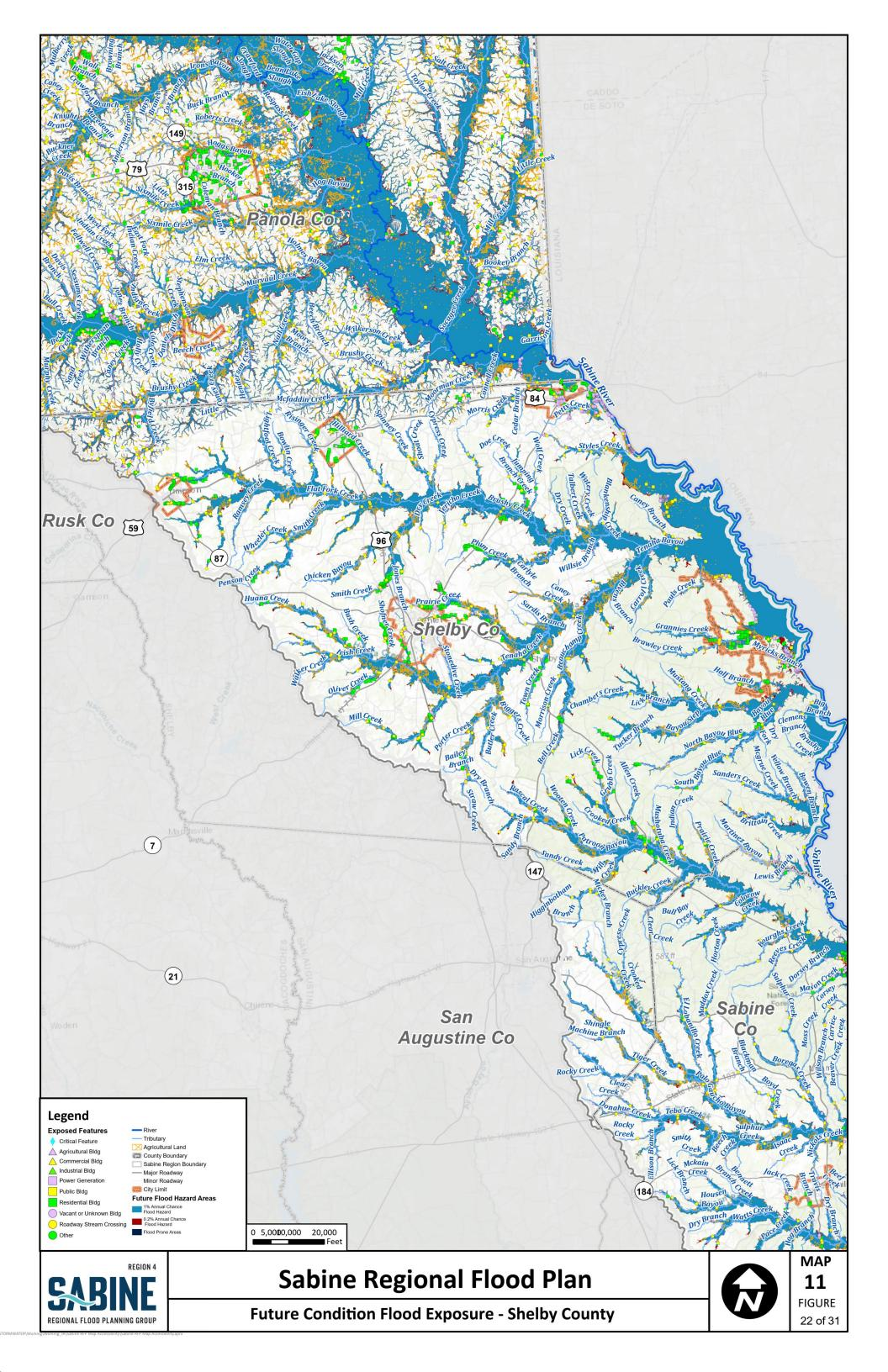


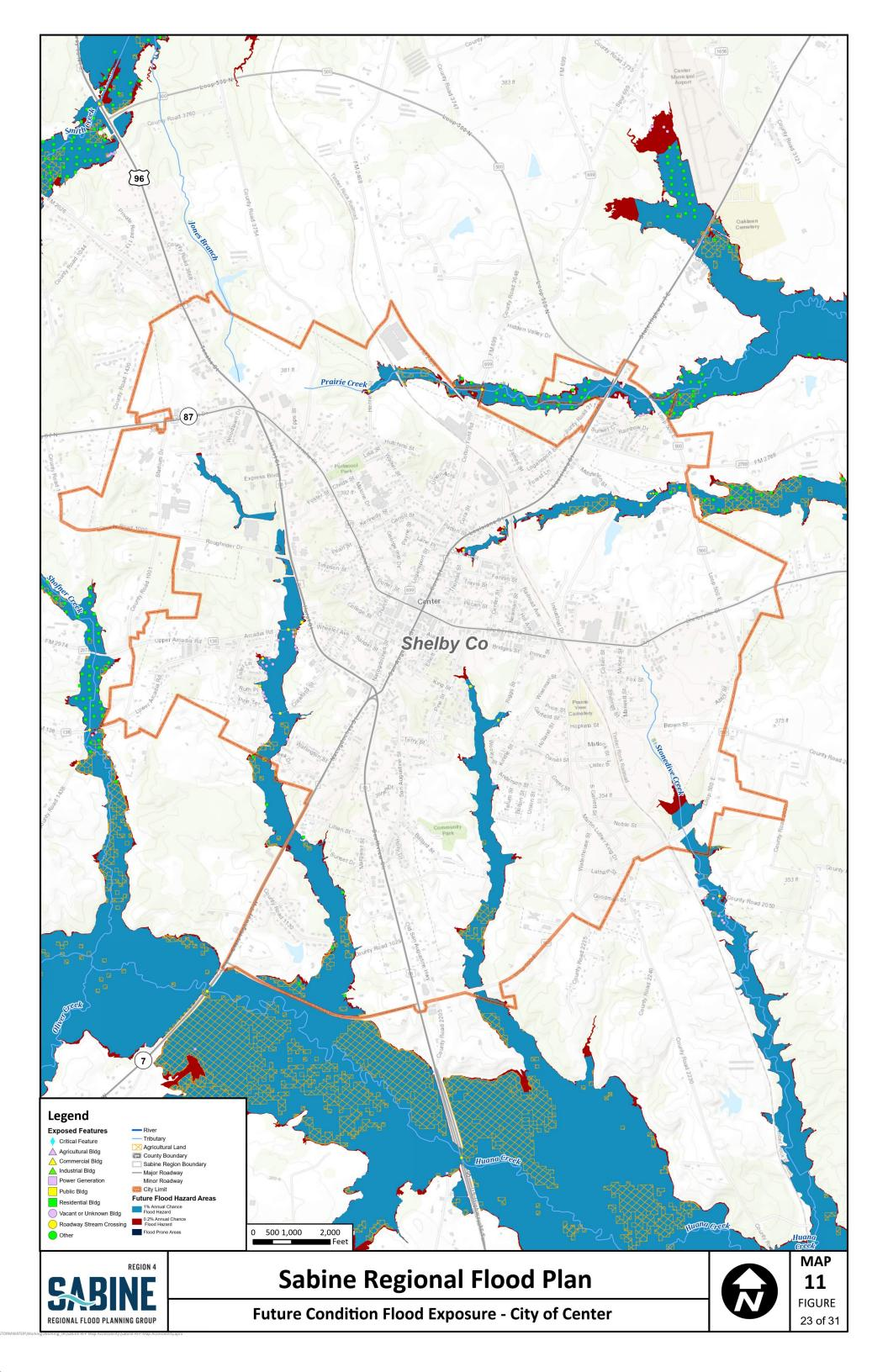


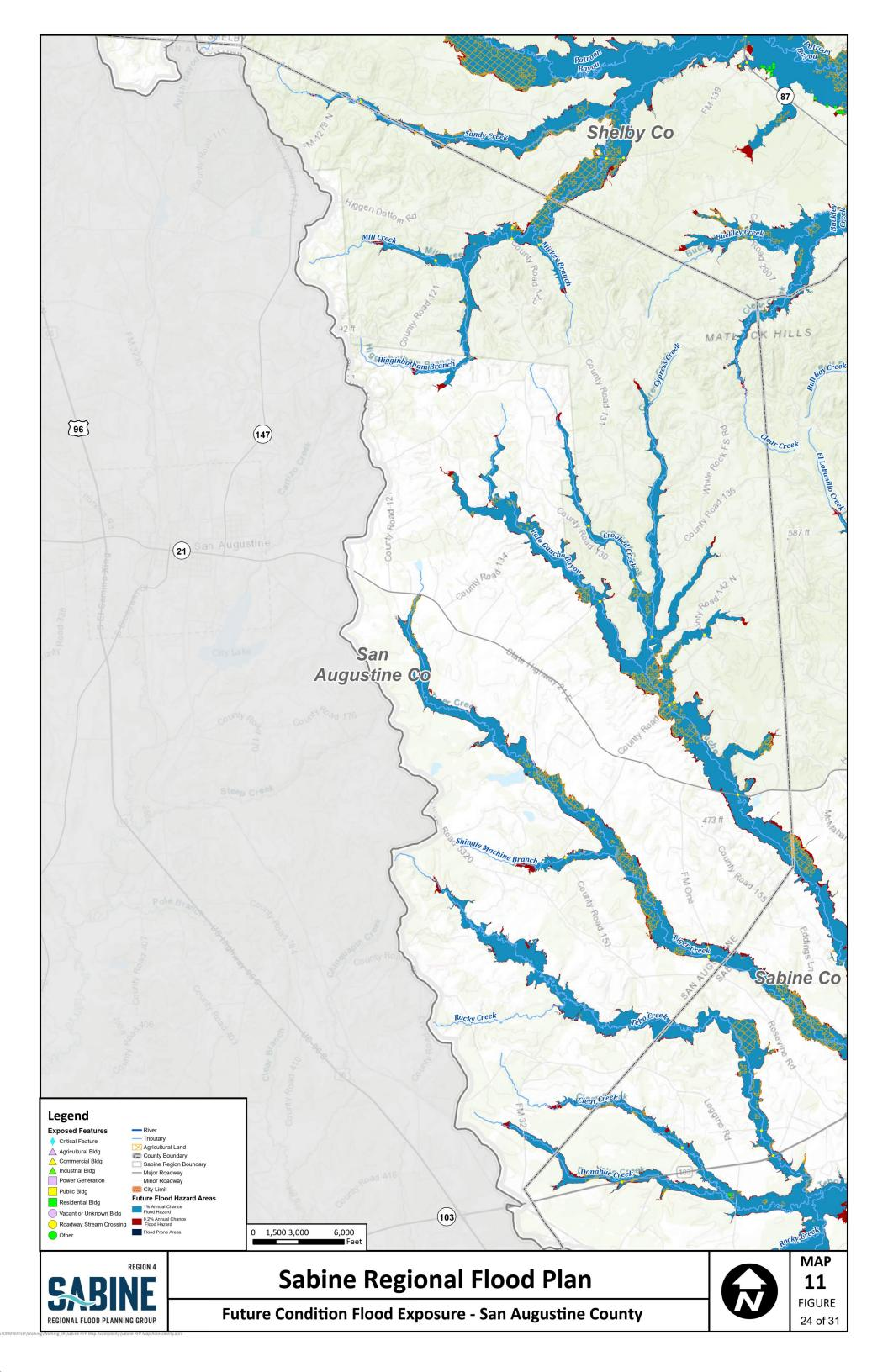


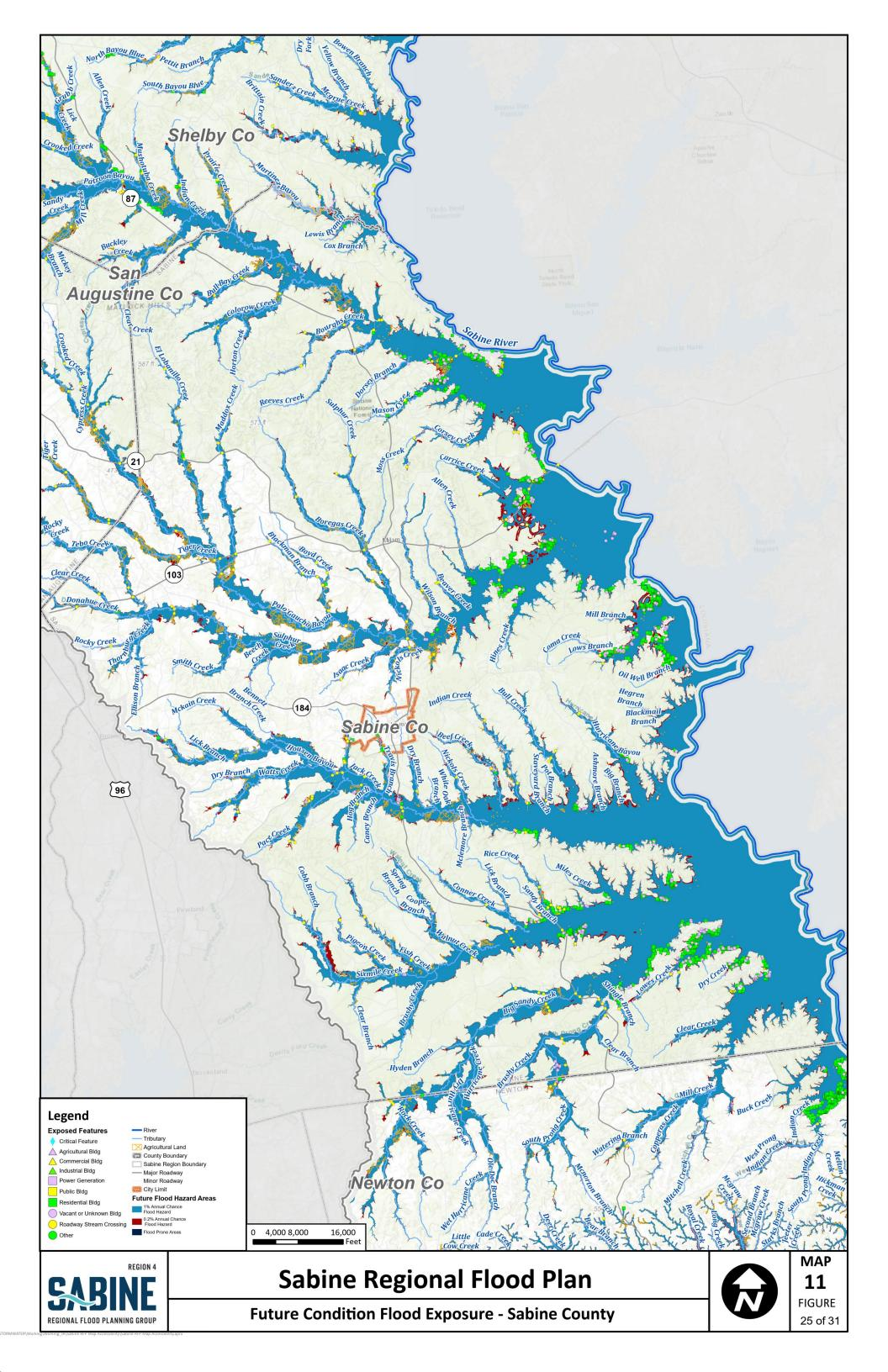


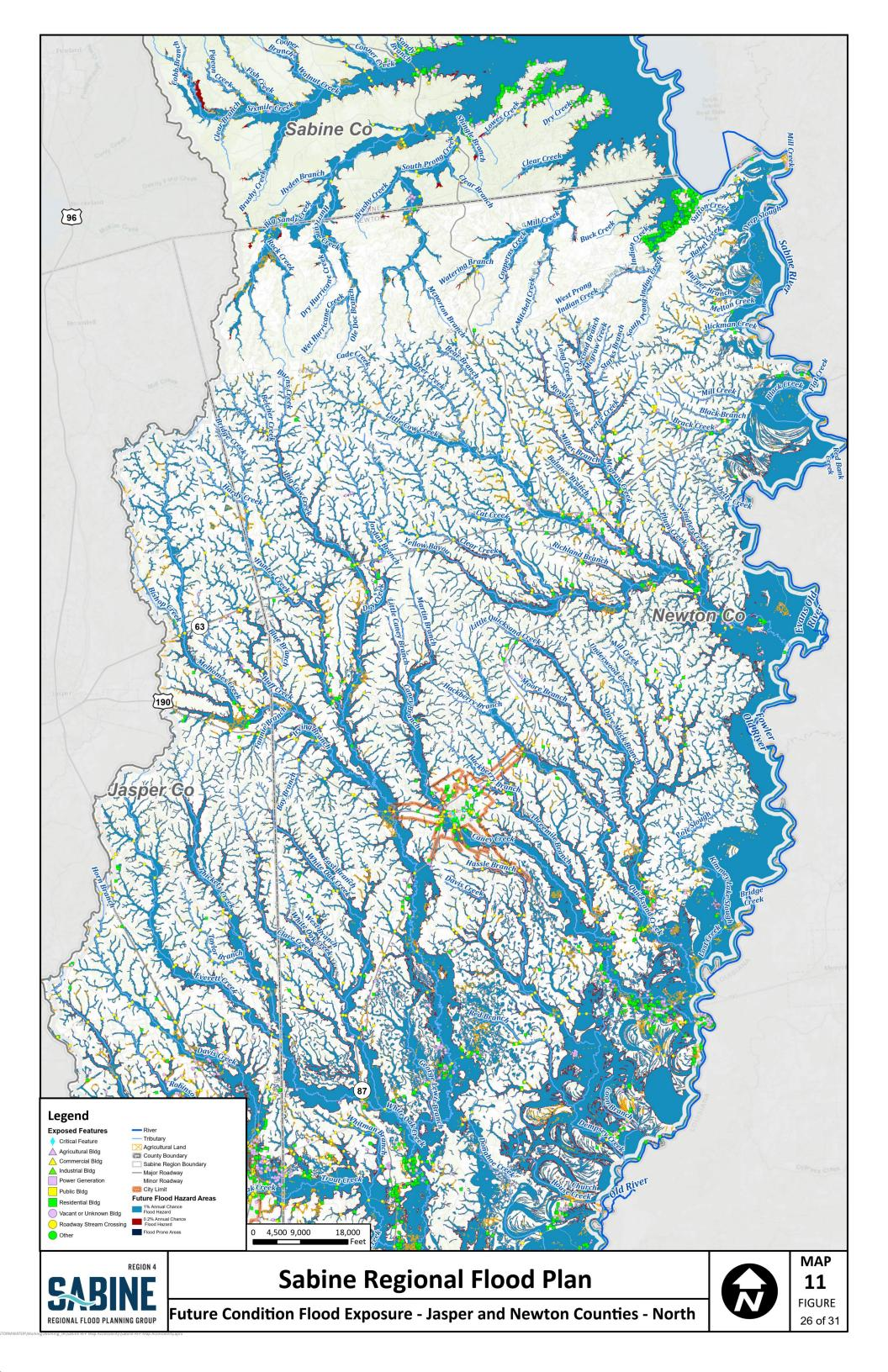


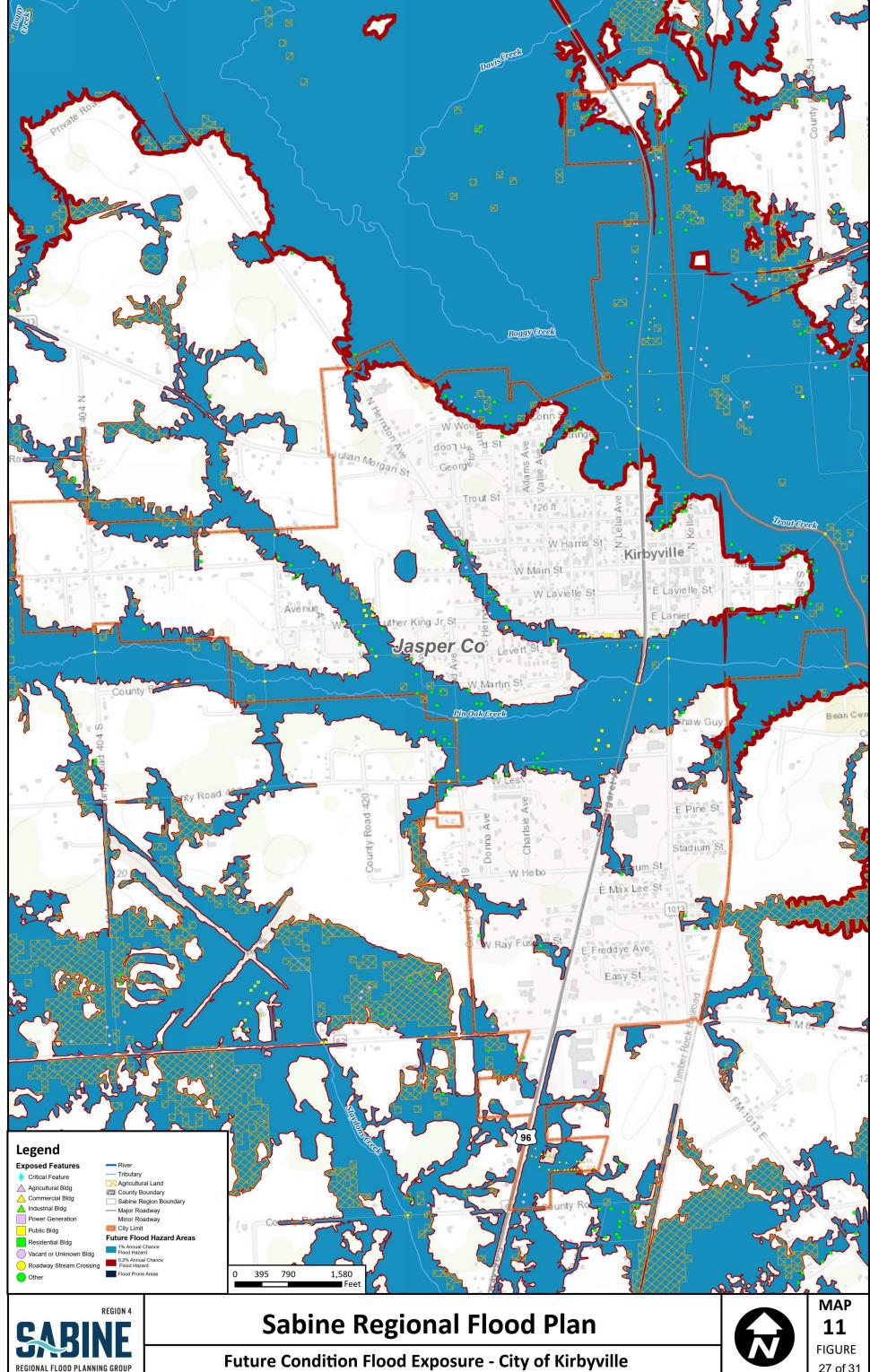












REGIONAL FLOOD PLANNING GROUP



27 of 31

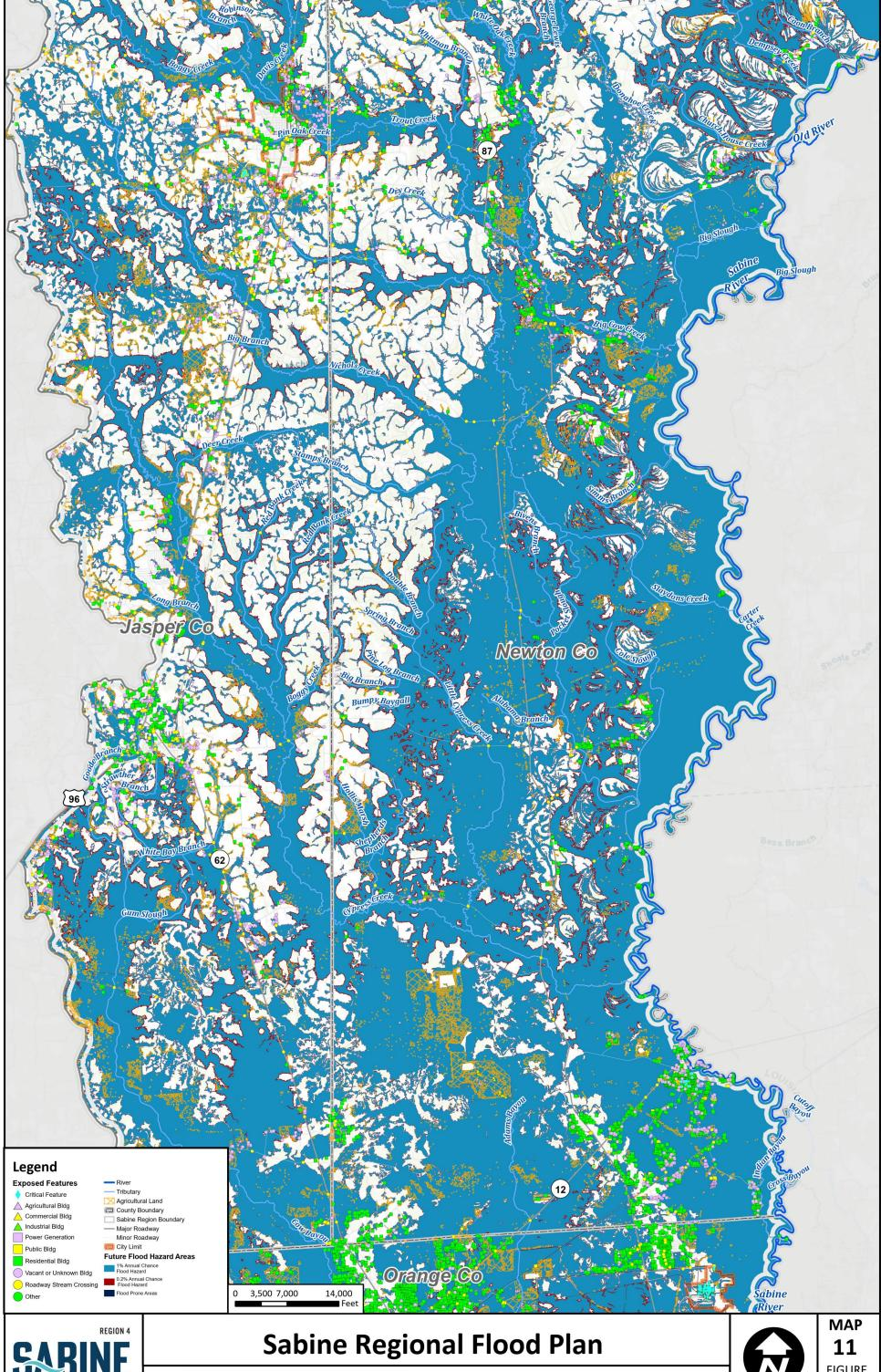
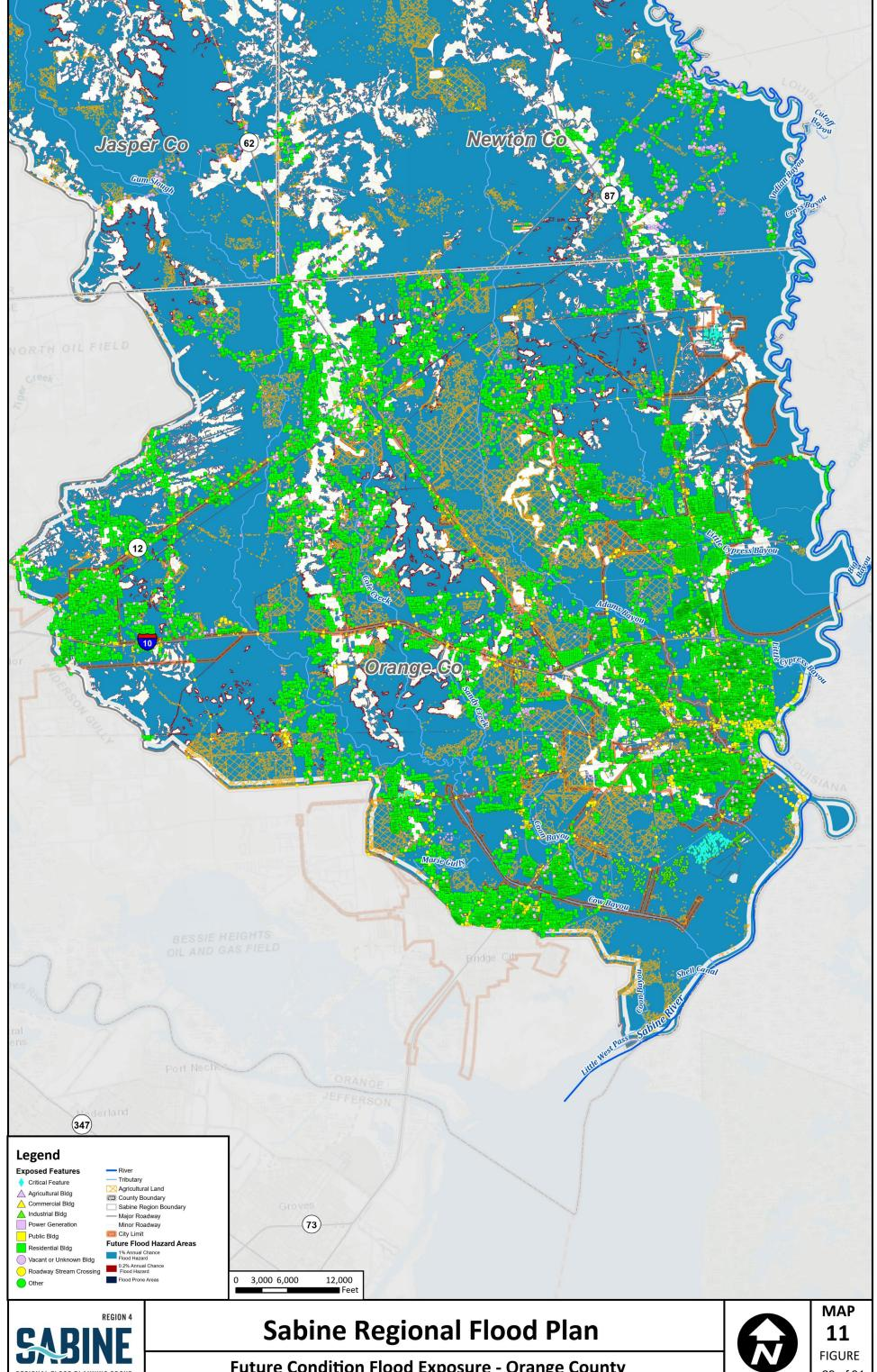






FIGURE 28 of 31

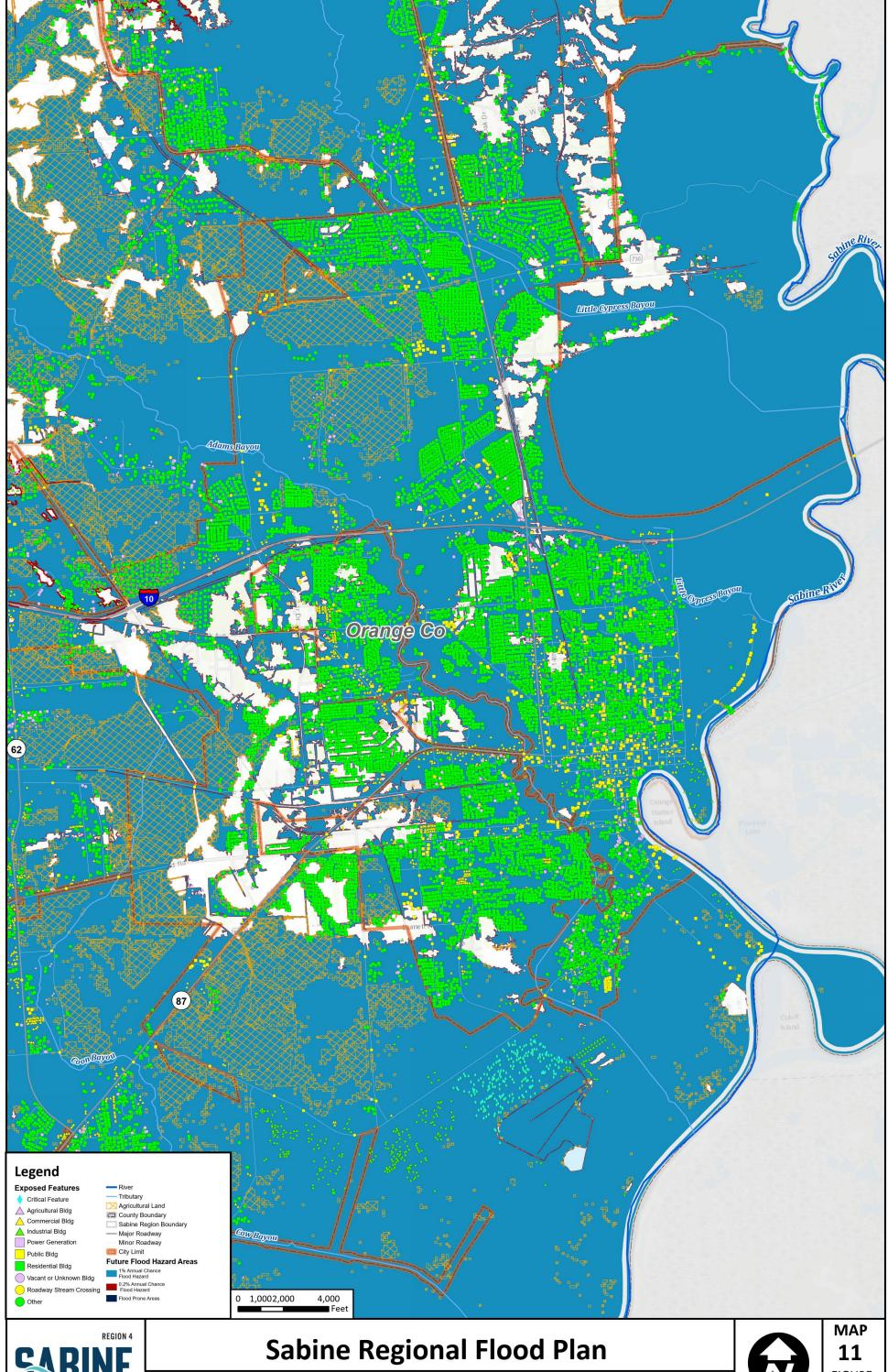


REGIONAL FLOOD PLANNING GROUP

Future Condition Flood Exposure - Orange County



29 of 31





Future Condition Flood Exposure - City of Orange



FIGURE 30 of 31

